

Learning
Lessons from
Disaster
Recovery: The
Case of
Mozambique

Peter Wiles Kerry Selvester Lourdes Fidalgo



The Hazard Management Unit (HMU) of the World Bank provides proactive leadership in integrating disaster prevention and mitigation measures into the range of development related activities and improving emergency response.

The HMU provides technical support to World Bank operations; direction on strategy and policy development; the generation of knowledge through work with partners across Bank regions, networks, and outside the Bank; and learning and training activities for Bank staff and clients. All HMU activities are aimed at promoting disaster risk management as an integral part of sustainable development.

The Disaster Risk Management Working Paper Series presents current research, policies and tools under development by the Bank on disaster management issues and practices. These papers reflect work in progress and some may appear in their final form at a later date as publications in the Bank's official Disaster Risk Management Series.

Margaret Arnold Program Manager Hazard Management Unit The World Bank 1818 H Street, NW Washington, DC 20433

Email: hazardmanagement@worldbank.org World Wide Web: http://www.worldbank.org/hazards

Cover Photo: Louise Gubb/CORBIS SABA

WORKING PAPER SERIES NO. 12

# Learning Lessons from Disaster Recovery: The Case of Mozambique

Peter Wiles Kerry Selvester Lourdes Fidalgo

The World Bank



Washington, D.C.

April 2005

### **Abbreviations and Acronyms**

ACT Action by Churches Together ADB African Development Bank

ADPC Asian Disaster Preparedness Center

ANSA Associação de Nutrição e Segurança Alimentar ASONOG Asociacion de Organismo No Gubernamentales

AWEPA European Parliamentarians for Africa

BoM Bank of Mozambique

CAFOD Catholic Agency for Overseas Development

CARE Cooperative for Assistance and Relief Everywhere, Inc.

CAS Country Assistance Strategy
CBO Congressional Budget Office
CCA Common Country Assessment

CCGC Coordinating Council for Disaster Management

CCM Conselho Cristão de Moçambique (Christian Council of Mozambique)

CRED Center for Research on the Epidemiology of Disasters

CTGC Disaster Management Technical Council
DEC Disasters Emergency Committee

DfID Department for International Development

DMI Disaster Mitigation Institute
DNA National Water Directorate

DPCCN Departamento de Prevenção e Combate as Calamidades Naturais

EC European Commission
EIU Economist Intelligence Unit

EU European Union

FAO United Nations Food and Agriculture Organization

FERP Flood Emergency Recovery Project FEWS NET USAID Femine Early Warning System

FRELIMO Frente de Libertação de Moçambique (Frelimo)

GDP Gross Domestic Product GoM Government of Mozambique

GTZ German International Cooperation for sustainable development

HIPC Highly Indebted Poor Country IDA International Development Agency

IFPRI International Food Policy Research Institute

IFRC International Federation of Red Cross and Red Crescent Societies
INAM National Meteorology Institute (Instituto Nacional de Meteorologia)

INGC Instituto Nacional de Gestão de Calamidades (Disaster Management National

Institute)

IRIN UN Integrated Regional Information Networks ISDR International Strategy for Disaster Reduction

LWF Lutheran World Federation

MADER Ministry of Agricultura and Rural Development

MFP Ministry of Finance and Planning

MOZAL Mozambique Aluminium

MRC Mozambique Red Cross (Cruz Vermelha de Moçambique)

NGO Non-Governmental Organization

OCHA UN Office for the Coordination of Human Affairs

OECD Organization of Economic Co-operation and Development

OFDA Office of US Foreign Disaster Assistance

OMM Organizacion Meteorologica Mundial (World Meteorological Organization)

PARPA Action Plan for the Reduction of Absolute Poverty

PRGF Poverty Reduction and Growth Facility
RENAMO Resistência Nacional Moçambicana
RESAL European Food Security Network

SADC Southern African Development Community

SCF Save the Children

SIDA Swedish International Development Agency

ToR Terms of Reference UN United Nations

UNDAF United Nations Development Assistance Framework

UNDP United Nations Development Programme
UNGA United Nations General Assembly
UNICEF United Nations Children's Fund
UNRC United Nations Resident Coordinator

USAID United States Agency for International Development

WB World Bank

WFP World Food Programme WHO World Health Organization

## Table of Contents

	eface	
ΕX	ecutive summary	)
Se	ection I: The Mozambique Country Case Study	
1.	Introduction and Background	1
	1.1 The ProVention Consortium lesson learning review	1
	1.2 Background to the Mozambique country case study	
2.	Background to Natural Disasters in Mozambique	3
	2.1 The natural disaster context in Mozambique	3
	2.2 The Mozambique context for recovery	
	2.3 The 2000 and 2001 floods	6
3.	Policy	3
	3.1 The context of poverty reduction and disaster management policies	3
	3.2 Recovery objectives and strategy	9
4.	Systems	10
	4.1 Needs assessment	10
	4.2 Coordination and implementation of recovery	
	4.3 Coordination and implementation at the district level	
	4.4 Community participation and communication	12
5.	Resources	
	5.1 Donor conference and response	
	5.2 Balance of payments and debt relief	
	5.3 Sectoral responses	
	5.4 Corruption	1 /
6.	Impact and Livelihoods	
	6.1 Introduction	
	<ul><li>6.2 Response to livelihoods.</li><li>6.3 Resettlement.</li></ul>	
	6.4 Housing	
	6.5 Gender equality	
	6.6 Political impact	
	6.7 Mitigation and preparedness	
7.	Conclusions and Lessons Learned	24
	7.1 Overview	24
	7.2 Lessons from the community survey	24
8.	Recommendations	26
An	nnexes	
A.	Mozambique Case Study Interviewees	27

B. Major Natural Disasters in Mozambique, 1976 – 1999	
C. Evolution of Donors' Response to Government Appeal on of August 28, 2001	Post-flood Reconstruction Program as30
D. Photographs	31
Section II: The Mozambique Community Survey	
Executive summary	36
9. Introduction	38 38
10. Main Results	
11. Examples of Good Practice	
12. Lessons Learned	
Annexes	
E: Questionnaires Used in the Field Work	61
F: List of People Interviewed for Community Survey	73
References	74

Boxes	
4.1 Mozambique's national disaster managem ent bodies	10
10.1 Chokwe District: social infrastructure development	48
10.2 Gaza Province – Chokwe District: Lhate Village	52
10.3 Maputo Province – Marracuene District	53
10.4 Inhambane Province – Govuro District: Nova Mambene	53
Tables	
5.1 Donors' response to the 2000 flood appeal as of August 28, 2001 (US\$ million)	
5.2 Funding by sector for 2000 post-flood reconstruction as of May 30, 2001 (US\$ million)	16
5.3 Commitments of donor funds by sector as of May 3, 2001	18
Figures	
5.1 Proportion of donor commitments to 2000 appeal as of August 28, 2001	13
5.2 Reconstruction funds under signed agreements and amounts received (US\$ million)	
5.3 Channels of reconstruction funds amount as of December 2000	
5.4 Allocations of reconstruction appeal to sectors, 2000	17

#### Preface

This report on the recovery period in Mozambique following the 2000/2001 floods was conducted by the ProVention Consortium as part of a five-country review of lessons learned from recovery after major natural disasters. The other four country studies – on Bangladesh, Honduras, India and Turkey – have been completed, and a *Synthesis Report* will be issued that summarizes the findings of the review. The ProVention Consortium is an international network of public, private, non-governmental, and academic organizations dedicated to reducing the impacts of disasters in developing countries. The activity was managed by the World Bank, and benefited from the guidance and conceptual inputs of a number of ProVention partners.

The study team for this initiative consisted of: Alcira Kreimer and Margaret Arnold of the World Bank's Hazard Management Unit (co-task team leaders for the activity); Tony Beck (lead consultant, India and Bangladesh desk reviews); John Telford (Honduras country mission and dissemination report); Peter Wiles (Mozambique country mission and Turkey desk study); Jonathan Agwe, Umkulthum Himid, María Eugenia Quintero, and Zoe Trohanis (research, editing, and administrative support). Margaret Arnold and Alberto Harth also participated in the Honduras country mission. Kerry Selvester, Lourdes Fidalgo and Isabel Guzman of the Food Security and Nutrition Association, Maputo, carried out the Mozambique community survey. The Disaster Mitigation Institute (DMI), Ahmedabad, carried out the India community survey under the direction of Mihir Bhatt. Alberto Harth supervised the Honduras community survey, which was carried out by the Asociacion de Organismo No Gubernamentales (ASONOG), and in particular María López. Professor Nurul Alam of the Department of Anthropology, Jahanirnagar University, Dhaka, wrote a background paper for the Bangladesh desk review. Professor Polat Gulkan of the Disaster Management Research and Implementation Center, Middle East Technical University, wrote a background paper for the Turkey desk review.

The guidance and support of the ad hoc committee that supervised the review is deeply appreciated: Margaret Arnold (World Bank), Yasemin Aysan (UNDP), Mihir Bhatt (DMI), John Borton (independent consultant), Eva von Oelreich (IFRC), Fenella Frost (DFID), Alberto Harth (CIVITAS), Alcira Kreimer (chair, World Bank), Ronald Parker (World Bank), David Peppiatt (ProVention Consortium), Aloysius Rego (ADPC), Sálvano Briceño, and Helena Molin Valdés (ISDR).

The support and assistance provided by Kerry Selvester and Lourdes Fidalgo at ANSA is gratefully acknowledged. Zulfa Mulla and Daniel Liborio da Cruz e Sousa at the World Bank Maputo office, Alexander Aboagye and Carlos Mucapera at UNDP and Yohannes Giorgis in INGC were also most helpful in supporting the review.

Thanks also go to a number of World Bank staff who supported this initiative and provided valuable feedback on the Mozambique case study: Roberto Chavez, Eleoterio Codato, John Flora, James F. Ford, Darius Mans, Maryvonne Plessis-Fraissard, Nemat T. Shafik, and Kathy Sierra.

Funding for the study was provided by the World Bank's Hazard Management Unit, the UK's Department for International Development and the Norwegian Ministry of Foreign Affairs under the umbrella of the ProVention Consortium. Their generous support is greatly appreciated.

## **Executive summary**

This report is part of a ProVention Consortium five-country<sup>1</sup> review of lessons learned from recovery after major natural disasters analyzing the strengths and weaknesses of recovery assistance from governments, donors, and civil society after the disasters occurred. Mozambique offers an example of a post-conflict country faced with major natural disasters. It also offers an example of recovery in an extremely poor and primarily subsistence livelihood population, but in a country favored by donors and receiving substantial amounts of both relief and recovery assistance. The review provides an overview of the recovery processes and highlights livelihoods and agriculture.

As part of the review, a Mozambican agency, the Associação de Nutrição e Segurança Alimentar (ANSA) carried out a community survey in three locations to assess the impact of recovery on communities, their livelihoods, and the roles played by local government and agencies.

#### Background to natural disasters in Mozambique

The World Bank notes that natural disasters, along with the social and economic impact of HIV/AIDS, are one of the main risks to the achievement of Mozambique's poverty reduction strategy. From 1965 to 1998, there were twelve major floods, nine major droughts and four major cyclone disasters. Following the end of the civil war in 1992, the government of Mozambique, the Mozambique Red Cross, national Non-Governmental O rganisations (NGOs), and international agencies moved away from the war-time relief mode. Development rather than emergency response became the priority. Agencies scaled down disaster response capacities that had become financially unsustainable. In 1999, a new national Government policy on disaster management was promulgated that created the National Disaster Management Institute (Instituto Nacional de Gestão de Calamidades (INGC) with an emphasis on coordination rather than delivery.

Mozambique is one of the poorest countries in the world, listed 170<sup>th</sup> out of 173 in the UN Human Development Index. Sixty-nine percent of the population lives below the established poverty line of US\$ 0.40 per day. A 17-year civil war and an extended period of attack and destabilization by South Africa in defense of the *apartheid* system resulted in at least one million deaths and devastated many parts of the country and its infrastructure. Over one third of the population was displaced at some point, and 1.7 million lived as refugees in neighboring countries. Following a peace agreement in 1992, elections were held in 1994 and the UN supervised the return of refugees, internally displaced people, and the demobilization of 92,000 ex-combatants.

Since the war ended, the country has maintained a high growth rate averaging 8 percent, partly due to the catching up process once land was accessible, as well as the development of substantial reconstruction projects, and mega projects such as the Mozal aluminum plant. Mozambique has rec eived continuous high levels of international donor support and has a substantial dependency on foreign assistance, with more than 50 percent of public spending and about two thirds of public investment coming from external sources. A significant factor bearing on the response to and recovery from the floods of 2000 and 2001 has been Mozambique's positive relationship with its donors. The Government's Action Plan for the Reduction of Absolute Poverty (PARPA) envisages reducing the proportion of GDP spent on priority social areas during 2004 and 2005.

In February 2000, Mozambique and its neighboring countries were battered by a succession of tropical storms. Heavy and persistent rain across Southern Africa resulted (for the first recorded time) in the simultaneous flooding of all of the major river systems that flow into the sea through Mozambique. Seven

<sup>&</sup>lt;sup>1</sup> The five countries reviewed are: Bangladesh, Honduras, India, Mozambigue, and Turkey.

hundred people died, 650,000 were displaced, and 4.5 million were affected, which equals about a quarter of Mozambique's population. A massive national and international relief operation avoided greater loss of life with 16,500 people rescued by helicopter and aircraft, and over 29,000 rescued by boats.

The 2001 floods mainly affected the central provinces of Mozambique and were caused by prolonged and intensive rains at the end of 2000 and in early 2001. About 500,000 people were affected, of which 223,000 were displaced. Agencies were better prepared to respond to the 2001 floods because the systems and contacts established in 2000 were in place.

#### Policy

Mozambique's recovery from the 2000 and 2001 floods took place in the context of the country's wider reconstruction and development following the end of the war in 1992. The 1999 National Policy on Disaster Management marked a shift from a reactive to a proactive approach to disaster management aimed at developing a culture of prevention. The national policy mainly concentrates on disaster response and preparedness as opposed to prevention and mitigation. The INGC's role in post-disaster recovery involves mobilizing resources and ensuring linkages between the emergency and rehabilitation phases and keeping the ministerial level Coordinating Council for Disaster Management (CCGC) informed of rehabilitation activities. National disaster risk management policy has yet to have the legal backing of a national disaster management plan. A draft plan is in the pipeline but awaits parliamentary approval. As a result, the INGC lacks a legal framework for action.

Prior to the 2000 floods many agencies had allowed disaster management and mitigation to drop out of their strategy and planning documents. The floods resulted in an updating of their strategy documents and a renewed commitment to disaster preparedness, response, and mitigation. However, there is little specific coverage in these policies for recovery strategies.

The government of Mozambique's objectives and strategies for recovery after both the 2000 and 2001 floods were similar. They aimed to move as quickly as possible from the relief mode to a recovery agenda. Recovery was seen by the government as an opportunity to move parts of the country forward, acting as an engine for development. Recovery should not merely restore the previous level of development but promote activities that will lead to reducing the vulnerability of the population and infrastructure to future disasters. In general, recovery took place in line with and in support of national reconstruction and development policies.

#### **Systems**

The overall assessments of recovery needs were made rapidly after the floods by the World Bank and the government in order to shift from emergency relief towards preparing for a donor conference. More detailed assessments for program planning purposes were undertaken by a wide range of ministries and agencies at national and local levels. It is not possible to generalize about these assessments, but there is a sense that beneficiary participation in assessment and program design was not always given a high priority. Recovery responses were generally managed and coordinated by the line ministries with the oversight of the CCGC.

Most post-flood recovery was undertaken within the framework of existing development programs. On a practical level, as the community survey found, this meant that reconstruction could be facilitated using standard ministry drawings and specifications for schools, health posts/centers, and hospitals.

The rate of implementation of reconstruction was a cause of concern to the government. It attributed delays in implementing recovery programs to donor requirements for such things as tendering, drawing up project documents, and developing budget mechanisms. It certainly seems that some donors have yet to institute systems that could facilitate the rapid implementation of recovery programs. The speed of recovery implementation has also been related to capacity and bureaucracy within the government. A number of agencies, including the World Bank, used a reprogramming or reallocation approach to facilitate their speed of response.

The community survey in three of the flood-affected areas found that coordination between the local authorities and external agencies was seen as one of the positive aspects of the post-emergency period by all key informants. However, its success depended on the philosophies of the external agencies and their commitment to coordination measures and not necessarily the organizational ability of the local government.

The community survey found that beneficiaries were often poorly informed about recovery plans and activities. Nobody in the communities visited was aware of the full recovery picture. This lack of information led to a sense of powerlessness and dependency. There was a general lack of transparency in the government and among NGOs about budgets, funding, and planning. Community participation in recovery remained rudimentary and generally consisted of providing labor, participation in committees, and compliance with a set of rules decided by external agents.

#### Resources

The International Reconstruction Conference held in Rome on May 3-4, 2000 was the key mechanism for raising funds for Mozambique's post-flood recovery. It was highly successful, raising pledges over the appeal's total of US\$449.5 million. There were a number of reasons for the extraordinarily high level of donor response, including the pre-existing level of donor support and commitment to Mozambique and the credibility of the appeal document. The government's rapid post-conference follow up and quick signing of legally binding agreements with the donors to firm up their pledges was also important.

In the appeal, the government stressed its commitment to maintain macroeconomic stability. Recovery expenditure was included in an additional government budget, which was separate from the main budget, to avoid imbalances with ongoing programs. The government aimed to make the impact of recovery income and expenditure on the national budget neutral. The negative economic impacts of the floods were offset by the positive response to the donor's conference. By 2001 the country had returned to high annual levels of GDP growth, and the economic impact of the 2000 and 2001 disasters was not seen as a major economic factor in the medium -term.

The World Bank issued a Flood Emergency Recovery project loan of US\$30 million after the 2000 floods to help Mozambique maintain its macroeconomic stability by supporting a higher level of imports necessary for relief and recovery activities. According to the World Bank's assessment, supported by the government, the loan achieved its main objective of helping to stabilize the economy after the floods.

In spite of growing concern about levels of corruption in Mozambique, there do not appear to have been any major diversions of recovery funds, and generally donors have been satisfied with the use of funds.

#### Impact and livelihoods

The community survey found that a very positive feature of Mozambique's recovery work has been the rehabilitation and reconstruction of damaged infrastructure. The funding available through the recovery programs made it possible not only to repair or replace existing infrastructure, usually to higher standards, but also to build new facilities where none existed before.

Agencies have shown mixed sensitivity to livelihoods in recovery programs. The community survey found that agriculturally-based rural communities with low levels of capital investment or agricultural inputs were generally well served by livelihood strategies that were restored rapidly after the floods.

The government and agencies generally avoided the issue of asset depletion involving larger capital items such as cattle and fisheries equipment. This has meant that some rural communities are significantly more vulnerable than they were before the floods. Asset replacement was generally carried out through associations and not to individual households. It is not clear whether the associations will continue to exist in the long-term or were merely convenient distribution mechanisms. Several successful examples of cash grants for rehabilitation were identified including a major USAID project that distributed US\$9.7 million to the female heads of 106.000 rural families.

The community survey found that post-emergency training and capacity building was minimal, with very few organizations working with the communities to identify existing skills for re-skilling, marketing opportunities, or alternative income sources.

After the 2000 floods, over 40,000 families were resettled to less flood-prone areas. This program raised a number of issues, including the distance some communities found themselves from their land. In some situations, there was tension with host communities. There is a need for further study of the impact of the resettlement program.

The community survey found that the provision of housing during the recovery period was one of the most positive interventions for affected populations, although standards, methods, and levels of assistance varied widely.

The recognition of the position of women by external agencies during recovery appears to have led to some changes in gender relations with, for example, more active participation by women in community groups. Using good practice, implementing agencies insisted that housing and land be registered so that women's rights were recognized. This was an important first step towards increasing women's habitational security.

Recovery plans also included provision for improving disaster response and mitigation. However at the district level, there has been little real capacity building to support contingency planning and preparedness, to build on positive experiences of coordination in the recovery phase.

#### Conclusions and lessons learned

Remarkably few evaluations have been done of the recovery period, so it is not possible to make a definitive judgment on the effectiveness and impact of the recovery processes after the 2000 floods. However, Mozambique's recovery from the 2000 floods broadly appears to have been effective and generally well handled. The 2000 floods in Mozambique demonstrated clearly that it is possible to make an impact and carry out extensive recovery activities when the disaster is high profile and the amount of money donated to the affected populations is large.

Recovery programs provided an opportunity for investments in upgraded services and infrastructure. Evidence from the community survey illustrated many ways in which some affected populations have been assisted, albeit somewhat passively, to resume their livelihoods. On the negative side, asset depletion has been neglected in the post-emergency period. Increased social capital was the most important positive aspect for affected populations. There are indications that some of the new social structures created - associations, community committees and resettlement areas - will strengthen the safety net for future disasters, but it is too early to state categorically that this will be a lasting effect of the post-emergency interventions.

Breaking the isolation of the rural communities through the provision of roads and bridges may be judged at a later date to be the single most important, long-term achievement of the recovery interventions. The importance of infrastructure construction and rehabilitation should not be underestimated when preparing contingency plans and developing a set of interventions to be considered post-emergency.

In terms of Mozambique's development of its disaster preparedness and mitigation plan, much will depend on the level of commitment given to it by the government and by donors. The importance of this area is shown when a devastating disaster (of the kind experienced in 2000) occurs, but institutional memories can be short and other priorities may dominate, particularly in economic and political areas. It is also a question of whether disaster management issues can be maintained as priorities when government budgets are likely to be under increasing pressure.

#### Recommendations

- There were a number of positive aspects of the 2000 and 2001 flood recovery programs, as well as some things that could be improved. Based on this experience, the INGC working with and through the Disaster Management Technical Council should develop good practice guidelines and codes for recovery work that can, in the future, inform contingency planning as well as disaster recovery work. These could include:
  - Good practice in terms of intensive labor-based infrastructure works for disaster mitigation
  - Where possible, the use of local rather than international contractors in reconstruction programs
  - Developing good practice in gender equality approaches
  - Developing good practice in relation to the recovery of complex livelihoods
  - Appropriate seeds and tools policies
  - Cash compensation schemes, building on the experience of the USAID resettlement grant scheme
  - Land tenure issues in relation to resettlement
  - Standards for housing
- 2. The ProVention Consortium should encourage governments, international and national agencies, and donors to increase levels of accountability and transparency through broader use of independent reviews and evaluations of recovery work. Future recovery programs after major national disasters should be the subject of system-wide evaluations, including donor performance, in order to learn lessons and increase accountability.
- 3. Increased evaluative work, as suggested above, should be used to strengthen civil society by enhancing Mozambican capacity for independent research and analysis.
- 4. Given the sensitivities and complexities associated with resettlement, it is important that a thorough and independent participatory evaluation is undertaken of the resettlement program so that lessons can be learned for the future.
- 5. Government, donors, and agencies should ensure that all major development programs include, as appropriate, disaster preparedness, mitigation, and contingency elements.
- There should be an increased emphasis by government, donors, and agencies on building capacity for disaster management at the district level. This will involve more sharing of information on budgets and planning.
- 7. Donors should ensure that reallocations and reprogramming arrangements are tracked and evaluated.

## SECTION I: THE MOZAMBIQUE COUNTRY CASE STUDY

## Introduction and Background

#### 1.1 The ProVention Consortium lesson learning review

This report is part of a five-country review of lessons learned from recovery after major natural disasters. The other four country studies – on Bangladesh, Honduras, India, and Turkey – have been completed, and a synthesis report summarizing the findings of the review, and drawing out similarities and differences between the different experiences of recovery, is forthcoming.

The lesson learning review has analyzed the strengths and weaknesses of recovery assistance from governments, donors, and civil society following major natural disasters. Lessons learned and good practice identified through this analysis will be of use to the donor community and governments in developing more effective policies and procedures, and in crafting future disaster assistance programs. For this reason one focus of the exercise is on how replicable good practice is achieved, and how constraints to overcoming good practice are overcome. The review has been made up of country visits (Honduras and Mozambique); desk studies (Bangladesh, India, and Turkey); and community surveys (Honduras, India, and Mozambique), with a strong focus on understanding recovery-related livelihoods of the affected population, and whether these have been supported by external interventions. Countries were selected to provide a representative picture of recovery.

The ProVention Consortium is a global coalition of governments, international organizations, academic institutions, the private sector, and civil society organizations aimed at reducing disaster impacts in developing countries. The Consortium functions as a network to share knowledge and to connect and leverage resources to reduce disaster risk. It focuses on synergy and coordination so that efforts, and benefits, are shared. Further details on the ProVention Consortium and its work can be found at www.proventionconsortium.org.

For the review as a whole, Tierney's (1993) definition of recovery has been used:

Longer-term efforts to (1) reconstruct and restore the disaster-stricken area, e.g. through repairing or replacing homes, businesses, public works, and other structures; (2) deal with the disruption that the disaster has caused in community life and meet the recovery-related needs of victims; and (3) mitigate future hazards.

#### 1.2 Background to the Mozambique country case study

Mozambique was selected for review as an example of a post-conflict country faced with a major natural disaster. It also offers an example of recovery not only in an extremely poor and primarily subsistence livelihood population, but also in a country favored by donors and receiving substantial amounts of relief and recovery assistance. The review provides an overview of the recovery processes and highlights livelihoods and agriculture. The floods in 2001, following those in 2000, provided an opportunity to see whether lessons had been learned between the two disasters.

The review is based on a range of interviews with key stakeholders (see annex A), as well as identification and analysis of relevant documentation. Stakeholders were selected to cover a range of government, donor, multilateral, bilateral agencies and organizations, as well as international and national NGOs.

The study was supported by a Mozambican non-profit organization, Associação de Nutrição e Segurança Alimentar (ANSA). ANSA also carried out a complementary community survey in three locations to assess the impact of recovery on communities and the roles played by local government and agencies. This review and the community survey were designed to focus on overlapping areas and to garner responses concerning recovery from both key stakeholders in the government and agencies and the affected population. The full community survey report appears in Section II of this document.

Apart from NGO evaluations of specific emergency programs, apparently no other post-emergency research has been carried out looking at recovery programs and their impacts on communities.

The areas visited were chosen to represent the characteristics of the flood-affected areas:

#### Chokwe

- Remote rural areas affected by the floods
- Rural area, closer to roads, affected by the floods

#### Marracuene

- Rural area affected by the floods, with resettlement
- Resettlement area (urban overspill)

#### Northern Inhambane

- Remote rural area affected by the floods with resettlement
- Rural area, resettlement close to road rehabilitation

The main constraints to this review were:

- A lack of evaluative and independent reports on the recovery phase
- The breadth of the subject matter to be covered, the review being an attempt at a small-scale, systemwide review
- The practical difficulties of getting interview time with key busy people in both the Government and various international agencies
- Due to scheduling difficulties, the reduction of the review team size shortly before the mission took place.

Chapter 2 of the report looks at the background to natural disasters in Mozambique. Post-flood recovery is then analyzed in terms of policy (chapter 3), systems (chapter 4), resources (chapter 5) and impact and livelihoods (chapter 6). Finally chapters 7 and 8 deal with conclusions, lessons learned and recommendations.

## **Background to Natural Disasters in Mozambique**

#### 2.1 Natural disaster context in Mozambique

The World Bank notes that natural disasters, along with the social and economic impact of HIV/AIDS, are one of the main risks to the achievement of Mozambique's poverty reduction strategy. From 1965 to 1998, there were twelve major floods, nine major droughts, and four major cyclone disasters. Droughts, exacerbated by the impact of the war, have had the most devastating impacts. Four major droughts and famine between 1980 and 1992 caused an estimated 100,000 deaths (Maule 1999; World Bank 2000c; 2001b) (see also Annex B).

The geography of Mozambique is dominated by ten main river systems that cross the country from west to east and drain into the Indian Ocean along Mozambique's 2,500 km coastline. The catchment areas of these rivers drain water from vast swathes of southern Africa, stretching into Botswana. The management of water flows from two major dams, the Cabora Bassa and the Kariba, also has a major impact on flood risks in Mozambique. Early warning and flood control systems for Mozambique are therefore a regional issue that involves close collaboration with other countries of the Southern Africa Development Community (SADC).

In addition to flood risks from high rainfall in the river catchment areas, Mozambique is prone to tropical cyclones that travel up the Mozambique Channel, particularly in the period of January to March each year.

Given Mozambique's propensity for natural disasters, a surprisingly small amount has been written on this subject. There is a distinct lack of analysis of flood-prone areas, flood impacts, and potential mitigation and preparedness measures. A review of the literature in 1999 found no information regarding socio-economic vulnerability to floods. Only 16 of the country's 500 hydro-meteorological monitoring systems were functioning in 1997 (Maule 1999).

There are historical reasons for the acknowledged lack of preparedness for the 2000 floods. Until the late 1990s, disaster management in Mozambique was a reactive process, mainly due to the instability and insecurity caused by 17 years of war (Maule 1999). Following the end of the war in 1992, the government of Mozambique, the Mozambique Red Cross, national NGOs, and international agencies wanted to move away from the war-time relief mode. Development became the priority, and disaster prevention and preparedness were not intergrated into those efforts.

The government disaster relief agency (Departamento de Prevenção e Combate as Calamidades Naturais, or DPCCN) had an unsustainable post-war delivery infrastructure of 3,000 staff and 400 vehicles. In 1999, Government decree no. 37 replaced the DPCCN with the National Disaster Management Institute (Instituto Nacional de Gestão de Calamidades or INGC) with an emphasis on coordination rather than delivery (see sections 3.1, 4.2).

During the same period, national agencies such as the Mozambique Red Cross and the Christian Council of Mozambique scaled down their disaster response capacities that had become financially unsustainable. One international NGO reported that it was working actively "to root out the remnants of emergency thinking" in its staff.

The scaling down of preparedness and response capacities during the late 1990s coincided with a period of few major disasters. This resulted in diminishing institutional memories (Maule 1999). Disaster preparedness and contingency planning among all agencies dropped off the list of priorities (UNICEF

2000a). Agency strategy documents for Mozambique did not heavily feature the possible threat of major natural disasters.

Seasonal flooding took place in early 1999, and the INGC and other agencies did draw up contingency plans for 2000 in anticipation of further flooding, although not on the scale that occurred. The government appealed for US\$2.7 million for immediate preparedness and mitigation activities, but less than half of that amount was pledged by international donors (ISDR 2002).

#### 2.2 The Mozambique context for recovery

Mozambique is one of the poorest countries in the world, listed 170<sup>th</sup> out of 173 in the UN Human Development Index (UNDP 2002). Sixty-nine percent of the population lives below the established poverty line of US\$ 0.40 per day.

The country has faced seemingly overwhelming odds since Independence in 1975. The Portuguese rapidly left a highly undeveloped country with very low levels of education and training and an economy and transport system skewed to the rest of southern Africa's economic needs. The creation of the rebel Renamo (Resistência Nacional Moçambicana) movement by the Rhodesian government in 1976, which was subsequently backed by South Africa, led to a 17 year civil war and an extended period of attack and destabilization by South Africa in defense of its *apartheid* system.

The war resulted in at least one million deaths and devastated many parts of the country and its infrastructure. Over one third of the population was displaced at some point, and 1.7 million lived as refugees in neighboring countries. Sixty percent of primary schools and 40 percent of primary health posts were destroyed.

Following a peace agreement in 1992, elections were held in 1994 and the UN supervised the return of refugees and internally displaced people, and the demobilization of 92,000 ex-combatants.<sup>2</sup>

Mozambique remains a developing democracy with substantial tensions between the Renamo areas of the north and center and the Frelimo areas of the south, including the capital Maputo. Second general elections were held in 1999 and Renamo, disappointed by the result, challenged the validity of the elections and threatened to set up its own government. These political developments were overtaken by the 2000 floods, but the volatile relationship between the two political parties in the Parliament remains an impediment to Mozambique's transition to a more stable political environment (MRC 2002). Rioting in parts of the north and central provinces of Mozambique in November 2000 was a painful reminder of the ongoing tension following the bitterly fought civil war. North-south tensions are further exacerbated by the difficult road communications in such a long country, with the major transport routes running east-west.

Economically, the Frelimo government, under heavy pressure from donors, started to transition from a centrally-planned economy with a socialist approach to a market economy back in 1987. Since the war ended, the country has maintained a high growth rate, averaging 8 percent, partly due to the catching up process once land was accessible, and once substantial recovery projects and mega projects began, such as the Mozal aluminum plant that started production in 2000 (Batley; GoM 2001c).

There are a number of features of this economic growth:

Agriculture and fisheries contribute 31 percent of Mozambique's GDP and engage 80 percent of the
population. Services, including tourism, account for around 40 percent of GDP, and manufacturing and
construction contribute 19 percent (African Development Bank 2002).

<sup>&</sup>lt;sup>2</sup> 70 percent of demobilized ex-combatants found secure jobs (UN 2000).

- Mozambique has received continuingly high levels of international donor support and has a substantial dependency on foreign assistance, with more than 50 percent of its public spending and about two thirds of public investment coming from external sources (Batley 2002).
- Economic growth has tended to be concentrated in and around Maputo, and to a lesser extent in Beira, in the center. Maputo produces 40 percent of GDP and accounts for 10 percent of the population (GoM 2001c). The impact of economic growth has been uneven with parts of the population of urban areas benefiting disproportionately, particularly in Maputo.
- There are substantial differences in social conditions across the country. The Infant Mortality Rate for Maputo is 60 per 1000 live births and 183 for Zambezia. In 1997 only 14 percent of women and 44 percent of men in the north were literate, compared with 77 percent and 93 percent, respectively, in Maputo (EC 2002).
- Mozambique's economy remains very dependent on neighboring economies, particularly that of South Africa. Zimbabwe's economic decline has had a negative impact on the Mozambican economy.
- There have been social costs of economic restructuring, for instance the liberalization of the cashew nut processing industry involved a loss of 10,000 jobs (IRIN 2/10/02).
- In September 2001, Mozambique became the third country (after Bolivia and Uganda) to reach the HIPC completion point, resulting in a reduction of total external debt by 73 percent since 1996 (WB News Release 25/9/01).
- Mozambique continues to be held back by its poor infrastructure. It still remains uneconomical or impractical to move food surpluses from one part of the country to another.
- The acute shortage of Mozambicans with higher education qualifications also remains a major impediment to development (WB 2001d). In 2000, only 6 percent of staff in the Ministry of Planning and Finance held university degrees (Fozzard 2002).

The Action Plan for the Reduction of Absolute Poverty (PARPA) envisages reducing the proportion of GDP spent on priority social areas during 2004 and 2005 in order to help bring government budgets into balance and reduce the country's dependence on external assistance. It remains to be seen whether this shift in resourcing can be squared with the massive need for continued investment in basic services such as health and education (MRC 2002a; SCF 2000a).

The Mozambican population is predominately young and rural, with only 23 percent of the population living in urban areas (provincial capitals) and almost half of the entire urban population living in Maputo city. (UN System Mozambique 2001). Mozambique has one of the lowest urbanization rates in the world (GoM 2001c).

A significant factor bearing on the response to and recovery from the floods of 2000 and 2001 has been Mozambique's positive relationship with its donors. The donors developed sympathy, respect, and solidarity for Mozambique during its suffering as an anti-*apartheid* Front Line State. Strong links were developed then with Nordic governments and the UN. Wider donor respect has grown through the 1990s as a result of the management of the economy and the success of the peace process. A key element of this donor support has been the United States' commitment, seeing Mozambique's continued political stability and economic growth as essential to its interests in southern Africa.

"Mozambique has become Africa's most successful example of post-conflict reconstruction and development. Rapid economic growth, poverty reduction and political stability have been underpinned by market reform, democratic development and national reconciliation" (EIU Mozambique Country Profile 2001).

"Mozambique is to be commended for its successful record of policy implementation, which has, over more than a decade, brought stability and rapid economic growth to one of the world's poorest countries."<sup>3</sup>

There is a long history of donor coordination in Mozambique and a continuing high level of coordination that has increased significantly over the last few years. Every sector has a donor or donor/government focal group. Increasingly, donors and government are moving towards coordinated sector-wide approaches and common mechanisms for appraising, monitoring, and funding sector programs. Health, education, agriculture, roads, and macro-financial support all have particularly strong donor or donor/government groups. Non-sector specific groups also exist, such as the EU Heads of Cooperation Group (DFID 2001).

In spite of the scale of donor support and the power that lies in donors' hands, there is a sense of partnership with the government in which the latter keenly exerts its sovereignty. Much of the donor-supported assistance is focused on working with and in support of government departments. However there have been some concerns that donors have weakened public administration by using semi-autonomous project management units and by hiving off government staff to their own projects (Montes 2000).

In relation to the impact of the flood disasters of 2000 and 2001 and the subsequent recovery process, some features of Mozambique's society can be noted:

- Nearly 70 percent of Mozambique's population falls below the official poverty line.
- Female–headed households are prominent in the South, as is a matrilineal society in the North. Mainly male migrant labor to the mines of South Africa has been an important livelihoods feature; 25 percent of households receive remittances (UNRC 2001a).
- As in the rest of southern Africa, HIV/AIDS is becoming a dominant feature of mortality rates. AIDS prevalence was 16 percent in 2000, but over 20 percent along some transport corridors (UNRC 2001a). HIV/AIDS now constitutes the greatest single threat to development (WB 2000f) and a constraint on economic growth with an estimated medium term loss of 1 percent growth of GDP (GoM 2001c).

The capacity and resources to work land are generally the limiting factors to cultivation in many areas of Mozambique (GoM 2001c). However, there was a low incidence of land conflict as millions of people returned to rural areas after the war ended, with the allocation of land being managed through local processes and with local leaders (Tanner 1996). The 1997 Land Law represented an important effort to integrate customary and formal legal frameworks, to secure land rights for communities, families and individuals, and stimulate development in rural Mozambique. It emerged from an unparalleled process of dialogue and collaboration between the government, civil society, and specialists (Tanner 2002). Some conflicting interests in land and resource use did emerge in post-war Mozambique, particularly in areas near Maputo (McGregor 1997). The community survey found that the post-flood resettlement program caused tensions in these areas.

#### 2.3 The 2000 and 2001 floods

Mozambique's floods in 2000 were created by a succession of tropical storms, starting with depression Connie between 4-7 February. Cyclones Eline and Gloria followed later in the month. Heavy and persistent rain across southern Africa resulted for the first recorded time in the simultaneous flooding of the Limpopo, Incomati, Umbeluzi, Save, Buze and Pungoe rivers. At least 700 people died, 650,000 were displaced and 4.5 million were affected, totaling about a quarter of Mozambique's population (GoM 2000f).

<sup>&</sup>lt;sup>3</sup> IMF Executive Board Deputy Managing Director and Acting Chairman Shigemitsu Sugisaki News Brief 01/93 Sept 20 2001 after a third review of Poverty Reduction and Growth Facility (PRGF).

The flooding devastated the agriculture sector, partly because of the prolonged nature of the inundation in some areas. 140,000 hectares of crops were destroyed or seriously damaged and irrigation systems were also destroyed. An estimated 350,000 livestock were lost or seriously injured and 6,000 fisherpeople lost 50 percent of their boats and gear (FAO 27/3/00).

A massive national and international relief operation avoided greater loss of life with 16,500 people rescued by aircraft and over 29,000 by boats (IFRC 2002). The displaced were accommodated in 100 temporary centers, the largest being Chiaquelane with a peak population of 80,000 people. Public health measures avoided measles and cholera epidemics. A feature of the international aid coordination was that it was set up within the INGC, with the latter being led during the peak of the operation by the Minister for Foreign Affairs and Cooperation. In this way, Mozambique preserved an element of national sovereignty and control.

The government of Mozambique made three successive appeals totaling US\$160 million for emergency assistance during February and March 2000 with a response of over 100 percent.

The 2001 floods mainly affected Zambezia, northern Sofala, then the Tete and Manica provinces in Central Mozambique during February and March. The floods were caused both by prolonged and intensive rains at the end of 2000 and in early 2001 in central Mozambique, and by neighboring countries' increasing flows from the Kariba and Cabora Bassa dams. In March coastal Nampula was hit by cyclone Dera. About 500,000 people were affected, of which 223,000 were displaced (see GoM 2001d for further details). Loss of life was minimal because of the slower onset of the disaster, as compared with the "wall of water" impact of the 2000 floods further south.

On February 21, the government of Mozambique declared a flood emergency and appealed to the international community for US\$30 million in emergency assistance. By mid-May 2001, 93 percent of the appeal had been met (GoM 2001d).

Agencies were better prepared to respond to the 2001 floods because the systems and contacts established in 2000 were in place. The rolling nature of the disaster made it a somewhat less daunting emergency than the 2000 floods. The government, the UN system, and the major agencies, such as the Mozambique Red Cross, had all undertaken lessons learning exercises and developed contingency plans, which resulted in significant improvements in responses (UNICEF 2002d). Preparedness measures had been taken, including the pre-placement of food, boats, and other relief materials. Contact with neighboring countries also resulted in some coordination of discharges from the Kariba and Cabora Bassa dams.

## **Policy**

#### 3.1 The context of poverty reduction and disaster management policies

Mozambique's recovery from the 2000 and 2001 floods took place in the context of the country's wider reconstruction and development following the end of the war in 1992. The objective of the government's Action Plan for the Reduction of Absolute Poverty (PARPA) 2001 – 2005 is to reduce the incidence of absolute poverty from 70 percent in 1997 to less than 60 percent in 2005 and less than 50 percent by 2010 (GoM 2001c). An assessment of the PARPA found that national ownership of the Plan was quite strong and that it was likely to contribute positively to Mozambique's poverty reduction efforts (Falck 2001). Various agency strategic frameworks are aligned to the PARPA, including the UN Development Assistance Framework (UNDAF) and the World Bank Country Assistance Strategy (CAS).

The PARPA does not give prominence to disaster mitigation and preparedness, however. A short section appears under "Other Areas of Action," after sections on tourism and the environment, which states that the national capacity to respond to natural disasters will be strengthened and the standard of the national early warning system improved (GoM 2001c). There are no specific indicators or budget allocations listed (GoM 2001c).

The National Policy on Disaster Management was passed in October 1999. This document marked a shift from a reactive approach to a proactive one towards disaster management aimed at developing a culture of prevention. The policy set up the National Institute for Disaster Management (INGC), replacing the DPCCN (see section 2.1). The INGC was intended to play mainly a coordinating role. The role of the community is stressed in the principles of the policy, although mechanisms for stimulating community level participation and building on people's disaster coping mechanisms are not described. The role of the INGC is further discussed in chapter 4.

The national policy focuses mainly on disaster response and preparedness. The INGC's role in terms of post-disaster rehabilitation involves mobilizing resources, ensuring linkages between emergency and rehabilitation phases, and keeping the ministerial level Coordinating Council for Disaster Management (CCGC) informed of rehabilitation activities.

National disaster policy has yet to have the legal backing of a national disaster management plan. As of the end of 2002 a draft plan was in the pipeline but yet to be brought before parliament. As a result, the INGC lacks a legal framework for action.

In general many agencies had allowed disaster management and mitigation to drop out of their strategy and planning documents. DFID's 1998 Country Assistance Strategy had a brief mention of drought and cyclone hazards but no mention of floods. The 1998 – 2000 World Bank Country Assistance Strategy (CAS) had little reference to the threat of natural disasters. However the 2001 – 2003 CAS notes a need to improve the Bank's evaluation of hazard exposure and help the government incorporate appropriate measures for reducing and transferring risks of future loss or damage (WB 2000f).

In policy terms, donor, UN and national agencies reacted to the 2000 disaster by updating their strategy documents and by renewing a commitment to disaster preparedness, response and mitigation. The 2000 UN Common Country Assessment (CCA) gave a high profile to disaster management under the right to personal security (UN 2000b). However, there was little specific coverage in agencies' policies of recovery strategies.

#### 3.2 Recovery objectives and strategy

The objectives of the government's reconstruction appeal were to:

- Re-establish minimum conditions for population resettlement
- Restore basic services potable water, sanitation, health, and education
- Restore self-sufficiency
- Restore social and economic infrastructure, providing employment opportunities wherever possible
- Strengthen national capacity to manage and execute infrastructure works
- Restore public infrastructure
- Restore private sector activities (GoM 2000d).

The recovery strategy was planned to function within a stable macroeconomic framework and to have a decentralized approach. It consisted of two parts:

- Restoring public services and reconstruction of public infrastructure with capacity building of public administration to manage future disasters in a sustainable manner
- Assisting the private sector through support for small economic agents, emphasizing the importance of small shops that support agricultural marketing and links between formal and subsistence economies (GoM 2000d).

The government's objectives and strategy for recovery following the 2001 floods were very similar (GoM 2001d).

In general recovery took place in the context of the PARPA with broad reconstruction and development policies already in place. Some policy development was needed, such as in the case of housing resettlement. There is also a move to develop a more comprehensive national water policy, which focuses mainly on water supply and does not refer specifically to natural disasters.

The government's policy, supported by the World Bank and other donors, was to move as quickly as possible from the relief mode to a recovery agenda. The government of Mozambique saw recovery as an opportunity to move parts of the country forward developmentally and to act as an engine for development. An underlying philosophy has been that reconstruction of infrastructure systems should not merely restore the previous level of development, but rather should promote activities that will lead to reducing the vulnerability of the population and infrastructure to future disasters.

The community survey for this review notes that a number of policy issues have been raised during the recovery period and could form part of the contingency planning for government, donors, and implementing agencies in future disasters (see chapter 8 and Section II).

The community surveys noted some examples of good practice in relation to recovery work that responded to the needs and situation of women. However, in policy terms, there seems to have been little priority given to gender equity.

## **Systems**

#### 4.1 Needs assessment

The World Bank and the government rapidly conducted overall the damage and needs assessment after the floods in order to move the agenda swiftly away from emergency relief and to prepare for a donor conference. It seems important that there was government ownership of the assessment report that went to the donor conference.

Several ministries and agencies at the national and local levels undertook more detailed assessments for program planning purposes. It is not possible to generalize about these assessments, but there is a sense that beneficiary participation in assessment and program design was not generally given a high priority (Cosgrave 2001) (see section 4.4).

#### 4.2 Coordination and implementation of recovery

Mozambique's national disaster management bodies are defined in the 1999 national policy on disaster management (see section 3.1) and are outlined in box 4.1 below.

#### Box 4.1: Mozambique's national disaster management bodies

**Coordinating Council for Disaster Management (CCGC)** - the government body chaired by the Prime Minister responsible for policy decisions relating to disasters. It comprises the Ministers of key areas including Foreign Affairs and Cooperation, Public Works and Housing, Transport and Communications, Health, Agriculture, and Rural Development.

**National Institute for Disaster Management (INGC)** - responsible for disaster management and the coordination of prevention activities, relief to disaster victims, and the rehabilitation of affected infrastructure. The INGC is an institute under the Ministry of Foreign Affairs and Cooperation and has provincial offices throughout Mozambique.

**Disaster Management Technical Council (CTGC)** - chaired by the INGC director, the Council comprises the Ministerial members of the CCGC plus representatives from bodies such as the Mozambique Red Cross, UN agencies, NGOs, etc. It is responsible for coordinating sector and ministry early warning systems, defining national alert and early warning systems, and proposing declarations of emergencies to the CCGC.

Sources: GoM 1999; UNRC 2001b.

In practice, as mentioned in section 3.1, the INGC's role in recovery is limited, and recovery responses were generally managed and coordinated by the line ministries with the oversight of the CCGC.

Much of the post-flood recovery work was undertaken within the framework of existing development programs. On a practical level, as the community survey found, this meant that reconstruction could be facilitated using standard ministry drawings and specifications for schools, health posts/centers, and hospitals. This was not the case for the construction of houses (see section 6.4).

The rate of implementation of reconstruction was a cause of concern to the government. It attributed donor requirements to delays in implementing recovery programs for such things as tendering, drawing up project documents, and developing budget mechanisms (GoM 2001d). It certainly seems that some donors have yet to institute systems that could facilitate the quick implementation of recovery programs. The gap in procedures between rapid relief response and lengthy development program procedures continues. The speed of recovery implementation has also been related to capacity and bureaucracy within the government (SIDA 2000b).

The government's 2000 reconstruction appeal document talks about a central c oordinating body to support the recovery of the private sector (GoM 2000f). However there is no evidence that this body has been active.

Donor coordination, both between donors themselves and with the government, was already well established before the disasters struck (see section 2.2). Existing coordination structures have continued to handle discussion of the recovery phase.

Some observers noted that recovery operations slowed as bureaucratic procedures were reinstated after the relief phase. Some NGOs experienced increasing problems and long delays in clearance with customs. This issue is linked to a wider need for clearer systems, policy, and legislation for the regulation of NGOs, including clarifying importation procedures (MRC 2002a).

A number of agencies used a reprogramming or reallocation approach to hasten their response. The World Bank reprogrammed some of its existing loans as a faster and more flexible way to meet Mozambique's short- and medium-term recovery needs, rather than designing and implementing a new multi-sectoral flood rehabilitation project (WB 2000d). As a result, nine of the fifteen operations, including roads, agriculture, health, and education had elements restructured to provide reconstruction funds totaling over US\$30 million (World Bank 2002).

A notable example of good practice was the World Bank roads program that already had a disaster contingency fund built into the original budget, thereby short-circuiting reprogramming procedures.

A broader issue about reallocations and reprogramming is that the impacts and funds involved tend to disappear off the monitoring and evaluation radar screen. It seems important that these mechanisms are monitored so that, for example, possible negative impacts on existing projects can be assessed and lessons for improvement learned.

#### 4.3 Coordination and implementation at the district level

The community survey in three of the flood-affected areas found that coordination between the local authorities and external agencies was seen by all key informants as one of the positive aspects of the post-emergency period. Agencies felt they were able to reach more affected people, reduce duplication, and increase accountability. An example of good practice in Marracuene and Manhica was the preparation of standard beneficiary lists in collaboration with the external agencies, the communities, and the local authorities. Time was taken to ensure the accuracy of the lists was based on a consensus. The lists were regularly updated and used by all agencies and the government for the resettlement of the population.

However the survey also found that although district authorities were able to maintain a certain level of coordination of post flood interventions through committees and regular meetings with external agencies, the balance of power remained with the agencies. The success of the coordination work depended very much on the philosophies of the external agencies and their commitment to coordination measures, rather than the organizational ability of the local government. Agencies were often reluctant to be fully transparent about their resource allocations and plans, and individual agency agendas could tend to dominate. In

Vilanculos however, it has been possible for the district coordination mechanism to be institutionalized, which in late 2002 aided drought relief activities in the province.

#### 4.4 Community participation and communication

The community survey found that beneficiaries were often poorly informed about recovery plans and activities, a situation that was tolerated as people had low expectations and very little awareness of their possible rights to information. Communities were never informed about the amount of money offered to them and were rarely informed about what they could expect to receive. People were grateful for what they did receive, but were not sure whether they had received all aid that was available. People were often called to meetings to be counted and put on lists, but were not told the purpose of the exercise. Nobody was aware of the full reconstruction picture in the communities visited. This lack of information led to a sense of powerlessness and dependency.

NGOs do not generally reveal their budgets to the local government; the local government does not share financial information with the NGOs; the central government does not reveal the amounts sent to the local government; nobody informs the recipients about possible goods and funds that may be available. The weight of power over information rests squarely with the "giver" and not the "receiver."

The community survey also found that community participation in recovery remained rudimentary and generally consisted of providing labor, participating in committees, and complying with a set of rules decided by external agents. In the words of one of the beneficiaries in Chokwe, "we were asked to stand in queues to leave our names, we didn't know what we were queuing for, just left our names and waited."

## Resources

#### 5.1 Donor conference and response

The International Reconstruction Conference held in Rome on May 3-4, 2000 was the key mechanism for raising funds for Mozambique's post-flood recovery. The appeal document and CD-ROM produced for that meeting had strong government ownership, with additional support provided by UNDP and the World Bank. UNDP played a key role in facilitating the conference (Simkin 2000).

The total reconstruction program appeal was for US\$449.5 million, and subsequent pledges totaled US\$456.48 million (Table 5.1). By August 2001, US\$437.15 million had been committed by agreements and US\$323.69 million had been disbursed or was under execution (72 percent of the total appeal amount).

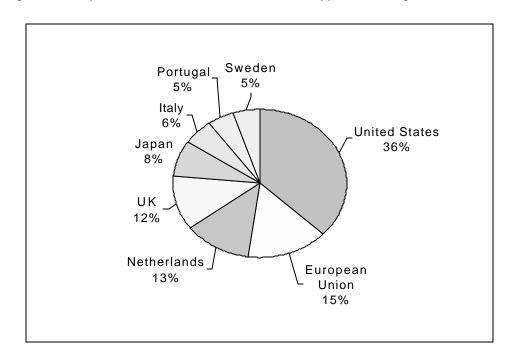
Table 5.1: Donors' response to the 2000 flood appeal as of August 28, 2001 (US\$ million)

	(US\$ million)	% of Appeal Amount
Appeal Amount	449.5	
Pledged in Rome	437.9	97
Confirmed post Rome	456.48	101
Committed by agreement	437.15	97
Disbursed or under execution	323.69	72

Excluding World Bank and Spanish government loans totaling US\$45 million

Figure 5.1 shows the proportional contributions of the major donors. The evolution of donor responses is given in Annex C.

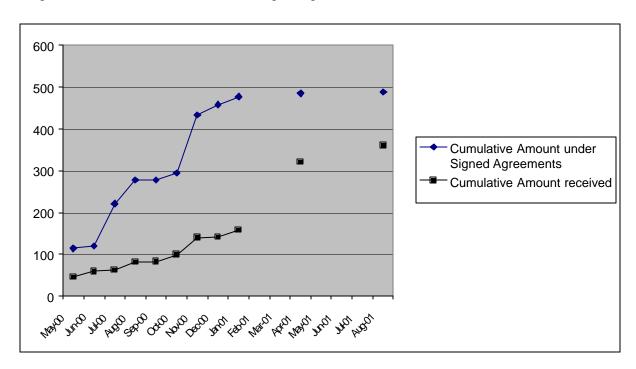
Figure 5.1: Proportion of donor commitments to 2000 appeal as of August 28, 2001



There were a number of reasons for the extraordinarily high level of donor response:

- The pre-existing level of donor support and commitment to Mozambique<sup>4</sup>
- Some carry-over of impact from the very high level of international media coverage for the floods
- The importance of organizing the conference as soon as possible after the disaster to benefit from the sympathy for Mozambique's plight
- The quality and credibility of the appeal document
- Follow-up to the conference: The government quickly signed legally binding agreements with the donors to firm up their pledges.

Figure 5.2: Reconstruction funds under signed agreements and amounts received (US\$ million)



In the appeal, the government stressed its commitment to maintain macroeconomic stability. Recovery expenditure was included in an additional government budget, separate from the main budget, to avoid imbalances with ongoing programs. The government aimed to make the impact of recovery income and expenditure on the national budget neutral. Both the government and UNDP advised donors to fund through existing government channels in order to strengthen national systems of accountability, transparency, and scrutiny. Figures for December 2000 show that about two thirds of funds were channeled through the Bank of Mozambique or the Treasury (see figure 5.3) (GoM/UNDP 2000b).

<sup>&</sup>lt;sup>4</sup> In their support to development programs, donors tend to focus on one or two provinces. This means that response to disasters "out of area" can present them with a dilemma as to whether to respond or not. However, in general this has not been a major issue.

Undefined Bank of 1% Mozambique **NGOs** 10% 3% Donor 28% National Treasury 36% **UN System** 5% Sector Account 17%

Figure 5.3: Channels of reconstruction funds amount (US\$ million) as of December 2000

Human resources for recovery were not raised as a significant issue during this review. However, it seems likely that recovery efforts have exacerbated Mozambique's structural shortages of skilled personnel, particularly in government when international agencies and the burgeoning private sector are paying.

#### 5.2 Balance of payments and debt relief

The total losses to the Mozambican economy from the 2000 floods were estimated at US\$600 million, of which direct losses amounted to US\$273 million and the balance to reduced production (US\$247 million), reduced exports (US\$48 million) and increased imports (US\$31 million). The consumer price index showed a rise of 9.7 percent in prices between January and March 2000. The GDP growth rate was 2.1 percent in 2000 compared with 8 percent in 1999. Inflation for 2000 was 11.4 percent against a government target of 10 percent, the highest in four years. There was a 66 percent increase in the cost of petroleum derivatives imports from 1999 from US\$72.5 million to US\$120.5 million (BoM 2000; GoM 2000f).<sup>5</sup>

The negative economic impacts of the floods were offset by the positive response to the government's reconstruction appeal and the first earnings from the MOZAL factory (BoM 2000). In 2001 the economy started to recover, reflected by a GDP growth of 13.9 percent attributed to agricultural production, post flood reconstruction, and MOZAL exports (BoM 2001).

The impact of the 2001 floods on economic growth was not expected to be significant (GoM 2001d), and the Bank of Mozambique noted that the economic impact of the 2000 and 2001 disasters was not seen as a major economic factor in the medium term (GoM 2001c).

Government policy throughout both years of floods was to maintain a stable macroeconomic framework and as much as possible to avoid recovery expenditure adversely affecting rates of inflation and levels of state

<sup>&</sup>lt;sup>5</sup> Arising from relief flights, increases in the price of crude oil plus more consumption for cars.

savings (GoM 2001d). This policy was as successful as might be expected, given the inherent weaknesses of the economy on the one hand and the levels of additional external support on the other.

The World Bank issued a Flood Emergency Recovery Project (FERP) loan of US\$30 million after the 2000 floods to help Mozambique maintain macroeconomic stability by supporting a higher level of imports necessary for relief and reconstruction activities (WB 2000d). Under this loan agreement, approved April 20, 2000, arrangements for procurement and disbursement were streamlined. Part of the loan could be set retrospectively against emergency purchases, and the normal World Bank rule that limited expenditure up to 50 percent on any one item was waived. In fact, the loan was used for the importation of petroleum products.<sup>6</sup>

According to the project evaluation, the loan achieved its main objective of helping to stabilize the economy after the floods. Although the impact of the FERP on inflation cannot be fully disaggregated, it seems likely that it had a positive signaling effect on exchange rates. The World Bank's comprehensive damage and needs assessment of the likely macroeconomic impact of the 2000 flood, which was made rapidly after the flood event, helped to set the agenda for the Rome donor conference, lent added credibility to the government's appeal for support, and probably acted as a catalyst for other multilateral and bilateral agencies, leveraging other funds (WB 2002).

In April 2000 the World Bank approved accelerated debt relief worth US\$10 million to cover 100 percent of IDA debt interest over the next 12 months. Under the existing HIPC process US\$120 million was shifted from debt service to social sectors during 2000. These funds were not limited to flood-affected areas (UNICEF 2000d).

#### 5.3 Sectoral responses

Although the overall scale of donor support for recovery was good, the spread across sectors appears to have been uneven, partly reflecting the donors' own priorities (Table 5.2). Productive sectors, agriculture, and education have been well subscribed, while health and social welfare, repairs of public buildings, and preparedness, early warning, and capacity building have been less well funded. For example, the National Meteorology Institute (Instituto Nacional de Meteorologia or INAM) has struggled to get funds for areas such as the replacement and reactivation of river and rain gauges and the development of a storm radar system (IFRC 2002). Elements of the capacity building program for the INGC have been greatly delayed and had still yet to commence in November 2002.

Table 5.2: Funding by sector for 2000 post-flood reconstruction as of May 30, 2001 (US\$ million)

	Appeal	Confirmed in Rome	Disbursed	% Disbursed against Appeal
Education	36.0	35.2	12.4	34
Health & Social Welfare	54.3	16.1	6.9	13
Social Sector - total	90.3	51.3	19.4	21
Infrastructure - total	213.8	255.3	65.5	31
Agriculture	58.9	62.5	37.0	63
Productive Sectors - total	123.6	152.9	103.0	83
Vulnerability Reduction	21.9	11.3	4.3	20

<sup>&</sup>lt;sup>6</sup> The preparation of this loan benefited from World Bank experience of responses to Hurricane Mitch in Honduras, floods and earthquakes in Turkey, and the 1998 flood in Bangladesh.

The 2000 appeal included an element of US\$77.7 million for the rehabilitation of the private sector, which was the first time that such an element had been supported by donors in an emergency appeal for Mozambique (GoM 2000f; UNGA SG 6/02).

#### 5.4 Corruption

Issues of corruption and organized crime have been increasingly noted as concerns in Mozambique (Gastrow; Hanlon). The assassination of Carlos Cardoso, a widely respected independent journalist in November 2000 who had been investigating a major banking scandal, brought these issues sharply into focus (UNRC 2001a). The 2001 annual donor consultative group meeting expressed concern about corruption and the slow place of legal and judicial reform (SIDA 2001b).

However, there do not appear to have been any major diversions of reconstruction funds, and generally donors were satisfied with the use of the funds (IRIN 7/9/01). For example, a water rehabilitation project funded by the Netherlands government that involved 66 contracts and covered US\$20 million with Mozambican companies received a clean audit and value for money report, with the work being speedily completed.

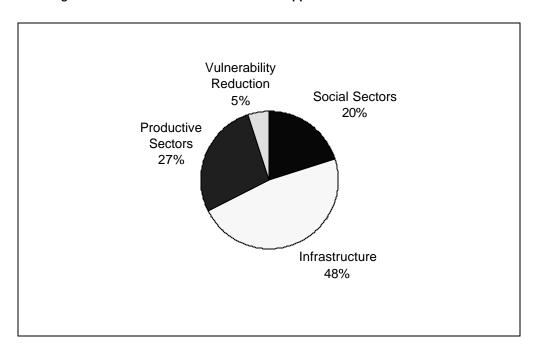


Figure 5.4: Allocations of reconstruction appeal to sectors, 2000

Table 5.3: Commitments of donor funds by sector as of May 3, 2001

	Total
Education	36
Health and Social Action	54.3
Sub-Total: Social Sectors	90.3
Water and sanitation	27.1
State buildings and equipment	26.6
Roads and Bridges	58.8
Railways, aviation and communications	60.3
Mineral resources and energy	16.4
Support for population resettlement	24.5
Sub-Total: Infrastructure	213.8
Agriculture	59
Livestock	4.4
Fisheries	22.1
Industry	12
Trade	19
Tourism	7.1
Sub-Total: Productive Sectors	123.6
Meteorology	7.1
Environment	5.3
Demining	7
Strengthening disaster management car	2.4
Sub-Total: Vulnerability Reduction	21.9
GRAND TOTAL	449.5

## Impact and Livelihoods

#### 6.1 Introduction

While it is not possible to make a definitive statement about the extent to which Mozambique's affected population has recovered, it certainly seems that there has been substantial level of recovery after the 2000 floods.

The community survey found that a very positive feature of Mozambique's recovery work has been the rehabilitation and reconstruction of damaged infrastructure. Communities have welcomed schools, health posts, water supplies, and roads. The funding available through the recovery programs made it possible not only to repair or replace existing infrastructure, usually to higher standards, but also to build new facilities where none existed before. In the areas where additional facilities were provided, they were provided in accordance with previously identified priority areas, and human and financial resources were made available to staff these new facilities. For example in Chokwe, 249 new classrooms were built in the recovery phase. In total 101 schools were rehabilitated, constructed and equipped. An additional 4,500 children were enrolled at school in the district.

Opportunities were also taken within recovery work to extend ongoing programs. For example, UNICEF was able to commence implementation of a school health program. Malaria prevention activities were extended to cover the whole of Gaza province under the National Malaria Control Program (UNICEF 2000d; Cosgrave 2001).

The government's PARPA identifies isolation and lack of roads as major contributing factors to rural poverty. The reconstruction of existing roads and the provision of some new roads have been welcomed by remote communities.

#### 6.2 Response to livelihoods

The community survey found that agriculturally based rural communities with low levels of capital investment or agricultural inputs were generally well served by livelihood strategies rapidly implemented after the floods. Seeds and rudimentary tools were distributed, people resettled, and plots of land were distributed for farming. The seeds and tools distributions were well coordinated and adapted to the realities of each of the areas covered. The introduction of new crops was carried out with extensive consultation and follow-up by the agencies. For example the introduction of orange flesh sweet potato was widely carried out in the flood-affected areas, introducing an ongoing food security and nutrition initiative by the Agricultural Research Institute. As a food security crop with high potential for improving infant feeding, women were particularly involved in the extension work, which emphasized weaning foods for young infants and included planting techniques and preparation of the potato.

Many households lost significant numbers of large livestock. Poorer households lost chickens and ducks. Livestock is an important part of a household livelihood and acts as a hedge against crop loss. Cattle are symbols of wealth and power within the community. The re-stocking of high value animals such as cattle was less common in all of the areas visited. When cattle were distributed it was always through a formal association or group distribution system. Small livestock were distributed with varying degrees of success. A number of villages were decimated by Newcastle's disease in chickens shortly after the restocking had been completed. The inability of the government and/or agencies to address the question of asset depletion

in the form of cattle loss has meant that the rural communities are significantly more vulnerable than they were before the floods.

The survey also found that communities reliant on fishing as part of their livelihood strategy suffered from the same constraints identified for the cattle rearing communities. Fishing was originally a household activity before the floods, but due to the cost of the capital equipment for fishermen, associations carried out the asset replacement. Fishermen have begun to work together in order to access the boats and nets offered. It is not clear whether the associations will continue to exist in the long-term or were merely convenient distribution mechanisms.

Some agencies supported livelihoods through existing savings and credit programs. In a well-established small credit scheme in Chokwe, the NGO World Relief gave cash grants to its clients after the floods in order to restock their businesses and begin repayment of the loans. This scheme was particularly targeted at female-headed households. The intervention was highly successful, as businesses were kick-started and the debtors did not default on their loans. Other organizations gave cash grants to supplement the distribution of construction materials.

USAID carried out a major resettlement grant scheme involving cash distributions tomore than 106,000 rural families in over 30 districts. The scheme distributed US\$9.7 million and aimed at helping people to reestablish themselves and also to jump-start economic activity. Each (usually female) head of household received a payment of about US\$92.

According to an independent evaluation (Abt 2002), grants were primarily spent on household goods (e.g., dishes, pots, pans, blankets), clothes, and livestock. The money was spent mainly near local distribution points, thus remaining in the region and stimulating sales and job creation by retail traders. Food prices increased substantially during and after the floods, but food inflation effects of the program were minor, given the tendency by households towards purchases other than food. The program contributed to the revitalization of distribution networks in affected areas. The extra income that trickled up to local retailers in the form of increased business allowed them to restock their stores and repair damages caused by the floods.

The community survey found that post-emergency training and capacity building was minimal with very few organizations working with the communities to identify existing skills for re-skilling, marketing opportunities, or alternative income sources. It appears that interventions to tackle these issues are seen as the prerogative of the development programs. This resulted in missed opportunities in terms of restoring and enhancing livelihoods for the affected communities. For example, the extensive infrastructure rehabilitation did not maximize impact on the communities by using intensive labor-based construction, skills of local craftsmen/women, and the creation of skills inventories for future use. In the road schemes that it supported, DFID did encourage the use of labor-intensive methods, rather than fully mechanized approaches. The National Roads Administration is gradually introducing social clauses into all road-building contracts in order to maximize the impact on local communities.

Many external agencies, particularly NGOs, insisted on collective distribution mechanisms for capital items, for example, cattle. Households generally needed to be part of an association or a trust group to receive livestock. In the area of housing construction, committees were formed to allocate, inspect, and implement the work. The external agencies also generally insisted on a gender balance in decision-making positions. It is difficult to judge whether this will result in new social groupings and ways of working in the communities, or whether the communities will return to their previous social organization. However, according to the fieldwork carried out, beneficiaries saw the changes as positive and stated that the approach had the added value of knitting the communities together after the disruption of the disaster. It seems therefore that there has been a mixed sensitivity of agencies to livelihoods in recovery programs.

#### 6.3 Resettlement

After the 2000 floods, 43,400 families were resettled to less flood-prone areas (IFRC 2002). Shelter assistance to those not resettling on approved sites was forbidden (Cosgrave 2001). The temporary accommodation centers were closed down as soon as possible after the disaster, and lack of preparatory work at some resettlement sites caused unnecessary suffering according to the Disasters Emergency Committee (DEC) evaluation.

The community survey shows that the resettlement program raised a number of issues:

- Many of the resettled populations had to move a considerable distance from their farms. This led to the
  households taking one of two options refusing to move and maintaining their homes in the lowlands
  but not receiving any official support, or living in the resettled areas and building temporary shelter near
  the farms during peak agricultural work periods. Facilities such as schools and health clinics are being
  provided in the resettled areas.
- Families resettled from the city of Maputo were please to find themselves with more space and privacy than previously experienced in the overcrowded suburbs. This was mentioned as a positive aspect. However, these families were faced with reinventing livelihood strategies becoming farmers instead of petty traders and social disruption with the male members of the household staying in the city during the week and only returning home at weekends in order to maintain jobs and other income earning opportunities. The majority of households in Marracuene was pleased with the new housing arrangements and felt that the fresh start may help to create a community spirit not apparent in the city, where criminality was one of the major risks to household livelihood security.
- In areas such as Chokwe where land was not an issue, resettled families were accepted and absorbed. By contrast, in Marracuene the resettled population has found it difficult to find land for farming in the area and was having to "borrow" land from residents in a type of sharecropping scheme. Initially in the resettled areas resident families did not benefit from new housing, but this created conflict within the communities, and the national NGO involved decided to expand the re-housing program to include all affected residents in the settlement areas.

These issues illustrate the sensitivities and complexities associated with resettlement. It seems crucial that there are full evaluations of the schemes so that lessons can be learned for the future.

#### 6.4 Housing

The community survey found that the provision of housing during the recovery period was one of the most positive interventions for affected populations. The general housing stock was improved in the hardest hit areas. There was no standard plan for house construction. Some NGOs required that communities organize themselves to build houses using a rotating system and mutual support. In other areas construction firms were hired to build the houses with a community housing committee formed to supervise the works. In northern Inhambane, households were provided with materials and cash in order to pay for labor.

In contrast to the education and health sectors, there were no standardized plans for low cost housing. The type of housing provided was largely decided by the NGOs and external agencies and was dependent on the amount of money available. As a result, standards varied considerably. Surprisingly many of the agencies failed to provide sanitation facilities. None of the new housing complexes, built to house displaced populations, contemplated alternative low cost sewerage options, such as septic tanks.

#### 6.5 Gender equality

The recognition of the position of women by external agencies during recovery appears to have led to some changes. In Chokwe, people claimed that gender relations had changed since and because of the disaster due to exposure to new ideas introduced by agencies. They cited a more active participation by women in community groups. External agencies insisted on female participation, for example in housing committees. In Marracuene, a less isolated area than Chokwe, people did not believe that changes in gender relations could be attributed to the floods, but had already been taking place due to factors including male migration and some increase in women's access to education.

The community survey found cases of good practice by implementing agencies working on resettlement that insisted that housing and land be registered so that women's rights were recognized. This was an important first step towards increasing women's habitational security.

#### 6.6 Political impact

The floods also demonstrated the political implications that natural disasters can imply. Inevitably the government's handling of the 2000 and 2001 floods responses and recovery were seen in political terms through the perspective of relationships with the Renamo opposition party. The opposition, mainly based in the north and center of the country, used the amounts of money pouring into the south after the 2000 floods to demonstrate that Frelimo was favoring its own areas. Apart from the fact of the magnitude of the disaster, this analysis also ignored the fact that, beyond the Maputo region, areas such as Gaza province received relatively little international development assistance prior to 2000 compared with areas further north.

Government arrangements for handling the recovery funds were done in such a way as to ensure that donor funds and government expenditure was not diverted from ongoing work in non-flood-affected areas. Some agencies, such as the Mozambique Red Cross, were sensitive to the issue of possible imbalances of expenditure and attention between the south and the north and ensured that their northern branches were fully involved in training opportunities and development of community based preparedness schemes.

The 2001 floods occurred in mainly Renamo areas, and clearly the government had to ensure that it was seen to respond as seriously and on a scale with the floods of the previous year. Hence the base for coordination of the 2001 response was in Beira rather than Maputo. Nevertheless the government had a dilemma because the 2001 floods were lesser in scale than those in 2000. It also judged that there could not be a repeat of the Rome donor conference. Instead the government organized a lower profile donor meeting in Maputo that included a strong element of report-back on 2000 floods recovery.

#### 6.7 Mitigation and preparedness

As stated earlier, opportunities were taken in the recovery programs to realize infrastructure that will be better able to withstand future flooding. This included building road embankments with drainage points to allow water to drain away quickly, to make some public infrastructure stronger and to resettle populations on higher land (IFRC 2002).

Recovery plans also included provision for improving disaster response and mitigation. Investments have been made in the Meteorological Institute (INAM) and in the INGC (GoM 2000f). The INGC's annual national preparedness plans have improved in quality. However there are concerns about the speed of work in developing the capacities of the INGC.

From the community survey field work, it seems that although district administrators may be aware of the need for contingency planning, there has been little real capacity building to support the good intentions. In

general, district administrations do not have the resources or experience to put into place mitigation and preparedness strategies. There is a need to capitalize on the positive experiences of coordination and generally good donor impression to build robust institutional mechanisms for disaster management at the district level.

National and international agencies have updated their strategy papers and also prepared annual contingency plans (UNRC 2001a; UN system 2002). A range of agencies including the Mozambique Red Cross, CARE, GTZ, the Christian Council of Mozambique and LWF are developing programs for community based disaster preparedness and disaster risk management, as well as revamping their disaster response capacities. However, in the areas covered by the fieldwork no agency was working with the communities to carry out vulnerability assessments on which to base mitigation plans.

The field survey found that communities were able to state clearly the safe areas in the vicinity of their villages. They were also clear that they would respond to flood warnings in the future. However, questions of preparedness were not raised by the communities who generally saw themselves as victims of the "acts of god" and not active players in the prevention of future disasters.

The further development of regional preparedness and early warning within the SADC early warning system and water management strategy frameworks will be crucial for Mozambique's flood preparedness and mitigation.

## Conclusions and Lessons Learned

#### 7.1 Overview

It is not possible to make a definitive judgment on the effectiveness and impact of the recovery processes after the 2000 floods. A wide range of agencies undertook lessons learned exercises looking at their responses to the 2000 and 2001 floods. After the 2000 floods the DEC agencies undertook a major evaluation of their relief and early rehabilitation work (Cosgrave 2001). Remarkably little evaluative activity has been done for the recovery period. An exception to this was the independent evaluation of the USAID cash relief scheme (Abt 2002). There has been little effort by any agency to pull together the documentation on recovery.

However, Mozambique's recovery from the 2000 floods appears to have been broadly effective and generally well handled. Recovery programs have provided an opportunity for investments in upgraded services and infrastructure (Cosgrave 2001). Evidence from the community survey illustrates many ways in which some affected populations have been assisted, albeit somewhat passively, to resume their livelihoods. Increased social capital was the most important positive aspect for affected populations and was achieved through the rehabilitation and construction of social infrastructures giving access to schools and health facilities. There are some indications that some of the new social structures created, associations, community committees and resettlement areas, will strengthen the safety net for future disasters, but it is too early to state categorically that this will be a lasting effect of post-emergency intervention.

On the negative side, asset depletion has been neglected in the post-emergency period. This is a serious problem due to the fragile nature of the rural economies.

The 2000 floods in Mozambique demonstrated clearly that it is possible to make an impact and carry out extensive recovery activities when the disaster is high profile and the amount of money donated to the affected populations is large. In lower profile emergencies, all the donated money is usually absorbed during the expensive relief period, leaving little room for maneuver in the recovery period. This was not the case in Mozambique where resources were pledged and continued to arrive over the two-year post-flood period.

In terms of Mozambique's development of its disaster preparedness and mitigation plans, much will depend on the level of government and donor commitment. The importance of this area is shown when there is a devastating disaster of the kind experienced in 2000, but institutional memories can be short and other priorities may dominate, particularly in economic and political areas. It is also a question of whether disaster management issues can be maintained as priorities when government budgets are likely to be under increasing pressure.

#### 7.2 Lessons from the community survey

The NGOs best placed to carry out effective recovery programs were those already working in an area. If "new" international NGOs can establish relationships with agencies already active in an area, the likelihood of the interventions having a sustainable impact is much higher. Time should be taken in the recovery period to identify partners, establish relationships with the local authorities, and identify key capacity building needs. The laying of firm groundwork will pay dividends in terms of the quality of the intervention.

Opportunities for capacity building were missed both within communities and with local authorities. Agencies' output-driven agendas focused on the houses, the health center, or the wells. By not involving local authorities in budgetary and planning processes, many of the District Administrations emerged from the floods with little or no knowledge of how to face the next disaster. These issues need to be seriously addressed by agencies intervening in post-emergency situations and should become part of a standard package of interventions.

Although asset loss is recognized as one of the major problems faced by households post-emergency, there is still reluctance among agencies to replace capital items for individual households. Capital items were distributed to associations or groups of households but generally not to individuals. The one example where capital was replaced directly, e.g., cash distribution in Chokwe, the results were positive and households were able to restart businesses and repay loans. There needs to be further discussion about the barriers to asset replacement.

Recovery interventions should take into account the importance of social capital and explicitly work towards enhancing social capital in affected communities. Positive examples were seen during the field work; in the new resettlement areas of Marracuene where resident committees were beginning to organize the "new" communities; in the associations formed by Vukoxa to guarantee the care of the elderly within the community; and, in the farming associations formed in Nova Mambone to encourage innovation in farming practices. These measures may change and improve the social safety nets available to households, if they are sustained after the initial input from external agencies. The building of schools and health posts with recovery money also positively reinforces social capital in previously under-resourced areas.

The lack of transparency and sharing of information created a culture of passive acceptance and a climate of misinformation. During the 2000 floods this did not result in major conflicts, but could become an explosive situation in the future. Agencies involved in post-emergency interventions should explicitly recognize the need for improved communication with beneficiaries and take measure to promote a culture of openness.

Breaking the isolation of the rural communities through the provision of roads and bridges may be judged at a later date to be the single most important, long-term achievement of the post-emergency interventions. The importance of infrastructure construction and rehabilitation should not be underestimated when preparing contingency plans and developing a set of interventions to be considered post-emergency.

In isolated areas, the influx of new ideas introduced during a stressful period seems to have changed some of the social behavior patterns, due probably to increased exposure to other ideas and to the external agencies' insistence of specifically targeting women. New patterns have been generated. In rural areas exposure to outside ideas was seen as fundamental to change.

Although asset loss was a serious blow to households, the improvement in the houses of people displaced through the floods has had a lasting, positive psychological effect on the beneficiaries. Without fail people were appreciative of the improved living conditions.

In the recovery period there was more time to allow for consultation. Consultation improved the nature of the interventions in this period, but participation leading to empowerment was rare, mainly due to the lack of transparency and equity between negotiating bodies. Government and the agencies held the balance of power and were not willing to openly discuss development needs and the resources available to carry out the interventions.

# Recommendations

- 1. Arising from the experience of the 2000 and 2001 flood recovery programs, the INGC working with and through the Disaster Management Technical Council should develop good practice guidelines and codes for recovery work that can, in the future, inform contingency planning as well as disaster recovery work. These could include:
  - Good practice in terms of intensive labor-based infrastructure works for disaster mitigation
  - Where possible the use of local rather than international contractors in reconstruction programs
  - Developing good practice in gender equality approaches
  - Developing good practice in relation to the recovery of complex livelihoods
  - Appropriate seeds and tools policies
  - Cash compensation schemes, building on the experience of the USAID resettlement grant scheme
  - Land tenure issues in relation to resettlement
  - Standards for housing
- Broader use of independent reviews and evaluations of recovery work would be useful to promote increased levels of accountability and transparency. Future recovery programs after major national disasters should be the subject of systemwide evaluations, including donor performance, in order to learn lessons and increase accountability.
- 3. Increased evaluative work, as suggested above, should be used to strengthen civil society by enhancing Mozambican capacity for independent research and analysis.
- 4. Given the sensitivities and complexities associated with resettlement, it is important that a thorough and independent participatory evaluation is undertaken of the resettlement program so that lessons can be learned for the future.
- 5. Government, donors, and agencies should ensure that all major development programs include, as appropriate, disaster preparedness, mitigation, and contingency elements.
- 6. There should be an increased emphasis by government, donors, and agencies on building capacity for disaster management at the district level. This will involve more sharing of information on budgets and planning.
- 7. Donors should ensure that reallocations and reprogramming arrangements are tracked and evaluated.

# Mozambique Case Study Interviewees

#### **Government of Mozambique**

Miguel Arcanjo Senior Officer, Bank of Mozambique

Sergio Gouveia National Director of Agriculture, Ministry of Agriculture and Rural

Development

Silvano Langa National Director, INGC

Filipe Lucio National Director, National Institute of Meteorology

Dr. Angelina Mausse Director of International Cooperation, Ministry of Planning and Finance

Dr. Leonardo Simao Minister of Foreign Affairs and Cooperation H. E. Roberto White Minister of Public Works and Housing

#### **United Nations Agencies**

Alexander Aboagye Economic Advisor, UNDP Isa Gerster Emergency Advisor, WFP

Yohannes Giorgis Chief Technical Advisor, Institutional Capacity Building, UNDP / INGC

Birte Hald Emergency Liaison Officer, UN Emergency Unit at INGC
Henny Matos Senior Assistant Resident Representative, Governance and

Environmental Unit, UNDP

Louise Maule Emergency Project Officer, UNICEF

Carlos Mucapera Program Officer, Governance and Environment Unit, UNDP

Marie-Pierre Poirier Representative, UNICEF
Peter Vandor Representative, FAO
Angela Van Rynbach Representative, WFP

Nadia Vaz Program Officer, Disaster Management. WFP

#### **Donors and International Organizations**

Aniceto Bila Operations Officer, World Bank

Lars Carlsson Coordinator of Rural Development Programs, Swedish Embassy

Julia Compton Sustainable Livelihoods Adviser, DFID

Jenny Eklund Development Advisor, European Commission Mozambique Dipac Jaiantilal Senior Macroeconomist, Africa Region, World Bank

A. J. H. Negenman First Secretary, Royal Netherlands Embassy

Christine de Voest Acting Team Leader, Increased Rural Incomes Office, USAID

Nicolas Lamade Advisor Disaster Risk Management, GTZ

Michele McNabb Senior Technical Advisor & Coordinator, FEWS NET

Daniel Liborio da Cruz e Sousa Agricultural Services Specialist, World Bank

#### Non-Governmental Organizations, the Red Cross, and Others

Alvaro Casimiro Coordinator, LINK NGO Forum

Carina Ismael Food Security Officer, Save the Children UK

Karen Johnson Community Development Officer, Save the Children UK

Dr. Joseph Hanlon Researcher and journalist Marc de Lamotte Country Director, CARE

Titus Macie Head of Emergency, Christian Council of Mozambique Rev. Dinis Matsolo General Secretary, Christian Council of Mozambique

Martha Newsome National Director, World Vision
Anthea Spinks Program Development, World Vision

Matt Pickard Mozambique Country Representative, Christian Aid

Fernando Pililao Emergency Program Coordinator and Water Adviser, CARE

Jim Robertson Head of Delegation, International Federation of Red Cross and Red

Crescent Societies

Fernanda de V. Teixeira General Secretary, Mozambique Red Cross

# Annex B.

# Major Natural Disasters in Mozambique, 1976 - 1999

### 1976 - 1989

Disaster	Date	Killed	Affected
Floods	1976 – 78	350	400,000+
Drought	1980 - 85	100,000	5,000,000
Flood	1981	unknown	500,000
Famine	1989	5,200	unknown

Source: Christie & Hanlon 2001; OFDA/CRED International Disaster Database.

#### 1990 - 1999

Disaster	Location	Туре	Date	Consequences
Floods	Pungue River, Sofala Province	Floods	1990	12,000 people displaced
Drought	Whole country	Severe drought	1992 – 1993	1.5 million people lacking food, 30,000 cases of cholera, reduced production, water shortages in cities and rural areas
Pest	Guro, Macossa, Manica Province	Rats	1993, 1994	
Cyclone	Nampula Province East coast of Mozambique	Cyclone Nadia	March 1994	52 people dead, 900,000 affected, massive destruction of infrastructure: roads, bridges, power lines, water systems, schools, health centers, houses, harbors, infrastructure, reduced agricultural production, epidemics
Drought	Central and Southern Mozambique	Drought	1994 – 1995	150 dead, 1,500,000 affected
Cyclone	Cabo Delgado and Nampula Provinces	Cyclone Bonita	January 1996	11 dead, 200,000 people affected, 170,000 ha of crops destroyed, houses, roads and railways destroyed
Landslide	Milange, Monte Tumbine, Zambezia Province	Landslide	January 1996	200 dead, 4,000 people affected
Pest	Buzi, Nhamatanda, Dondo, Sofala Province	Red Locust	1996 – 1997	
Cyclone	Sofala, Tete, Manica and Zambezia Provinces	Tropical storm Lisette and floods	January 1997	87 people dead, 300,000 affected, 17,000 houses destroyed
Cyclone	Gaza, Inhambane, Maputo	Tropical storm Grettelle	February 1997	2,759 houses, 5 schools, and 1 health center destroyed
Floods	Vilanculos, Machanga, Govuro, Inhambane Province	Floods	February 1999	15 people dead, 404,000 people affected. 50,000 ha of cultivated land flooded, roads and gas pipeline, water treatment plants damaged

Source: WFP in United Nations System Common Country Assessment, 2000.


# EVOLUTION OF DONOR'S RESPONSE TO GOVERNMENT APPEAL ON POST FLOOD RECONSTRUCTION PROGRAMME

28-Aug-01 (in US\$ million)

Donor/Grants	Pledged in Rome	Confirmed Post-Rome to Date*	Committed through Agreement	Disbursed or under execution
African Development Bank	0.500	0.500	0.500	0.500
Austria	1.000	1.000	1.000	0.700
Belgium	8.000	16.000	15.000	
Canada	0.000	5.780	5.780	4.420
Cyprus	0.000	0.016	0.016	0.016
Denmark	12.500	12.921	11.743	4.883
Engen		0.150	0.150	
European Union	60.400	55.300	55.300	36.600
Finland	4.000	4.000	1.070	0.430
France / AFD	5.400	13.900	9.500	1.250
France / MCF		3.780	2.110	1.140
Germany / GTZ		2.820	2.820	2.388
Germany/KFW	15.500	18.500	11.780	11.780
(celand	0.500	0.600	0.500	
treland	5.300	5,300	5,300	5,300
Itary	22,000	20,000	20,000	15,000
Japan	30.000	28,000	28,000	15,000
Moroego	0.100	0.100		
Netherlands	45,000	45.000	45,800	18,000
New Zealand	0,100	0.093	0.093	0.093
Norway	8.000		6.824	4,235
Portugal	18.000	18,000	18,000	18,000
Sweden	-20.000	18.000	18,000	16.000
Swizerland	7.800	6.093	4.745	3.152
United Kingdom	44.800	41.920	41.920	\$2.800
United States/USAID	131.000	132.000	132.000	132.000
Silbiotales (A ) (253) Loans (	<b>1.11 (3.11.11.11.11.11.11.11.11.11.11.11.11.11</b>			
World Benk		30.000	36.328	28.738
Spain	15,000	15,000	15,000	8,000
legate spiral for a second				

Refers to pleages confirmed post frome and changes due to adjustments resulting from consultations with individual denors thereafter.

# **Photographs**



Post-flood resettlement site in Marracuene (Peter Wiles)



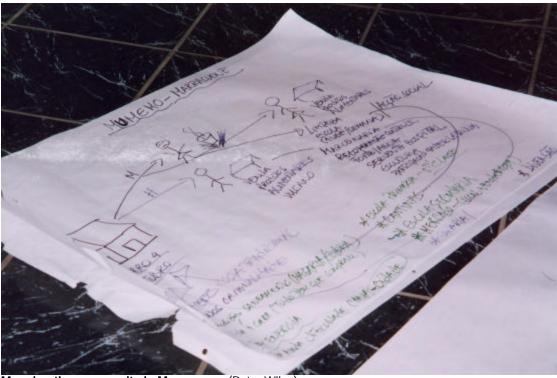
House in Marracuene (Peter Wiles)



Marracuene resettlement site (Peter Wiles)



Community survey focus group at Marracuene (Peter Wiles)



Mapping the community in Marracuene (Peter Wiles)

# SECTION II: THE MOZAMBIQUE COMMUNITY SURVEY

# **Executive summary**

This document presents the findings from a field case study carried out by ANSA (Food Security and Nutrition Association - Mozambique) in October/November 2002 to collect information about post-emergency recovery interventions and their impact on households affected by the 2000 floods in Mozambique. The study is part of a wider review of post-emergency recovery interventions in Bangladesh, Honduras, India, Mozambique, and Turkey coordinated by the World Bank and the ProVention Consortium. Field work for the Mozambique community survey was carried out in the southern provinces of Gaza, Maputo, and Inhambane, which were areas affected by the 2000 floods. Community interviews and exercises were conducted and a wide range of key informants interviewed during the field work, including government officials, international NGOs, and national NGOs. The areas of inquiry were: role of intervening institutions; changes in household livelihoods; gender questions; and the impact of recovery interventions.

The main findings from the study show that:

- The level of coordination among institutions improved in the recovery period (in comparison with the relief period), but local authorities remain under-prepared for mitigation and preparedness for future disasters.
- In remote rural areas the level of confidence between the intervening parties was higher than in communities closer to urban centers, where a climate of mistrust was often found.
- Knowledge by intervening agencies does not necessarily translate into measures that support
  livelihoods. This led to a failure to adequately address asset depletion in the affected communities
  with subsequent implications for increased vulnerability to disasters. Communities where
  households have complex livelihood strategies are not well served by agencies in the postemergency period due to the difficulties of tailoring interventions that take into account numerous
  different livelihood strategies.
- Communities and the local authorities were consulted extensively about interventions; however, the balance of power continues to rest with the external agencies that are less than transparent about program possibilities.
- Extensive social and economic infrastructure rehabilitation and construction was carried out with positive impacts on communities, in particular the remote rural communities.
- Questions arising around resettlement varied in each of the areas studied. Problems arose due to the resettlement of urban households in rural areas; resettlement of peasant farmers to high ground distant from farms; and the loss of land by farmers due to resettlement programs.
- Community groups in Chokwe accredited changes in gender relations to the floods, citing exposure
  to outside influences as the main reason for change. However the overall consensus was that
  sustainable change will only be possible when women are exposed to educational and capacity
  building opportunities.
- In terms of the impact on livelihoods, asset depletion was the most important negative factor not tackled in the post-emergency period. Increased social capital was the most important positive aspect and was achieved through the rehabilitation and construction of social infrastructures, such as schools and health facilities.
- Beneficiaries continue to be victims of a lack of information about issues that concern them and their families. The lack of information led to a sense of powerlessness and dependency.
- There were low levels of targeting due to the nature of the disaster and the low levels of inequality in the affected areas. Livelihood analysis did not lead to improved targeting, but rather a better selection of intervention.
- Many of the agencies involved in the post-emergency phase of the disaster have established contingency plans including reinstating emergency departments within the organizations; training of staff; and establishing written procedures for emergency response. Local government may be aware of the need for contingency planning but there has, to date, been little real capacity building

to support the good intentions. Communities were able to state clearly the safe areas (above flooding) in the vicinity of the villages. However, in the areas covered by the fieldwork no agency was working with the communities to carry out vulnerability assessments on which to base mitigation plans.

The study found the following examples of good practice in the recovery period:

- good coordination mechanisms between all of the institutions;
- delivery mechanisms that emphasized the use of community groups for targeting support had the added value of knitting the communities together after the disruption of the disaster;
- gender-sensitive land tenure questions were tackled by the local authorities and external agencies thereby ensuring access by women to secure habitation; and,
- extensive infrastructure rehabilitation was generally carried out to high standards.

The lessons learned during the field exercise can be summarized as:

- the need for intervening agencies to maintain good coordination mechanisms;
- the best-placed NGOs are those already working the area;
- there were missed opportunities in the recovery period for capacity building;
- inadequacy of measures to alleviate household level asset loss increased household vulnerability;
- institutions that have a longer term strategy will make better use of the available resources;
- recovery interventions should take into account the importance of social capital and explicitly work towards enhancing social capital in affected communities;
- the lack of transparency and sharing of information creates a culture of passive acceptance and a climate of misinformation;
- there is still a gap between consultation and participation;
- breaking the isolation of the rural communities through the provision of roads and bridges may be judged at a later date to be the single most important, long-term achievement of the postemergency interventions; and finally,
- breaking the isolation for rural communities can be a boon for gender relations but needs to be backed by capacity building measures.

## Introduction

#### 9.1 Overview

The following field case study was carried out under the auspices of the ProVention Consortium. The field case study was undertaken in the southern provinces of Mozambique to collect information about post-emergency recovery interventions and their impacts on households affected by the 2000 floods. Field work was carried out in the provinces of Maputo, Gaza, and Inhambane approximately two years after the disaster. The results of the fieldwork are described and aspects of best practice identified. The last section of the document presents lessons learned as identified by the people interviewed and the team of researchers during the field work exercise.

The study is part of a larger review that intends to examine how patterns of recovery assistance have evolved following major natural disasters, and the strengths and weaknesses of such patterns in terms of their furtherance of disaster reduction and sustainable development in these countries. The lessons learned and good practice identified through this analysis are intended to be of use to the donor community and governments in developing more effective policies and procedures and in crafting future disaster assistance programs. The exercise will focus on how replicable good practice is achieved and how constraints to overcoming good practice are overcome. The lesson learning exercise is comparative; it is intended to draw out similarities and differences between the different experiences of recovery.

#### 9.2 Background

The national poverty rate in Mozambique is 69.4 percent. Two thirds of the population lives in absolute poverty with income below the established poverty line of US\$0.40 per day. The poverty rate is higher in rural areas (71.2 percent) compared with urban areas (62 percent) and about 82 percent of the poor live in rural areas. Mozambique has a total population of 17,656,150.7

In the past ten years, since the end of the 17-year civil war, Mozambique has shown a tendency for strong economic growth. The government's main economic policies, as outlined in the poverty reduction strategy paper (PARPA) (GoM,2001), are to achieve high rates of economic growth, consolidate macroeconomic stability, and improve the delivery of social services.

However, in January 2000, Mozambique was hit by devastating floods affecting the southern provinces of the country. In late February when Cyclone Eline hit the coast, there was a second wave of flooding in the provinces of Inhambane, Gaza, and Sofala. The dramatic nature of the floods resulted in an outpouring of goodwill and support; large amounts of emergency relief and recovery money were pledged to the victims of the disaster.

The floods caused over US\$750 million worth of damage and affected 2 million people. An estimated 500,000 people were left homeless or displaced. The large amounts of money received directly by the government of Mozambique or channeled through international agencies allowed the government and relief agencies to offer immediate support to the affected populations and also plan an extensive rehabilitation exercise.

<sup>&</sup>lt;sup>7</sup> World Food Summit Document. Ministry of Agriculture and Rural Development /FAO, 2002.

#### 9.3 Methodology

The study was carried out in October and November of 2002 in three of the provinces most affected by the 2000 floods, namely, Inhambane, Gaza, and Maputo. The fieldwork was coordinated by ANSA (Food Security and Nutrition Association), an NGO based in Maputo. The team consisted of three nutrition and food security consultants and local researchers. ANSA was previously involved in the DEC evaluation (Cosgrove 2001)<sup>8</sup> and has extensive knowledge of the areas visited for the case study. ANSA worked with the NGOs active in each of the study areas, namely; Vukosa in Chokwe; Action Aid and Kulima in Marracuene; and CARE and Intermon in northern Inhambane. The NGOs helped to contact community leaders and facilitate the field work.

39

#### Selected areas

The rationale for the selection of the areas was as follows:

#### Province of Gaza: Chokwe District

The district of Chokwe and the town of Chokwe were extensively damaged during the floods. The town was completely submerged, and the surrounding rural areas were cut off for a number of weeks. A large camp at Chacalane was created and housed over 70,000 displaced people. The camp attracted worldwide attention and support from over 30 international organizations.

Chokwe, a previously under-funded district, received attention and finances from a wide range of sources. Parts of the district of Chokwe have high agricultural potential due to an extensive irrigation scheme. However, during the war the irrigation scheme was destroyed and was not rehabilitated. The interior of the district is semi-arid, suffering from periodic droughts and food shortages. Household livelihood strategies are based around subsistence agriculture, migratory labor (South African mines), and cattle.

The district of Chokwe was selected to represent:

- Isolated rural communities
- High profile during the emergency
- High levels of damage
- Limited livelihood strategies

#### Province of Maputo: Marracuene District

Marracuene district is situated approximately 30 km from Maputo city. The district was affected by flooding with hundreds of families displaced from low-lying farm lands. Marracuene lies on the main north –south highway. Displaced populations from the city of Maputo were resettled in Marracuene. There is a certain level of population pressure on land in Marracuene. The district has a high level of female-headed households with a strong tradition of migratory male labor to South Africa? and the city of Maputo. The livelihoods of the residents of Marracuene are varied, with petty trading being an important aspect of economic survival for the poorest households.

The district of Marracuene was selected to represent:

Accessible rural community

, 100000121014141

<sup>&</sup>lt;sup>8</sup> The DEC joint agencies appeal for the Mozambican floods raised over US\$35.5 million. An independent evaluation of all NGO programs funded by DEC was carried out by Valid International and ANSA in 2000/1.

<sup>&</sup>lt;sup>9</sup> Figures for migration to South Africa are extremely difficult to find. Some illustrative statistics from the Mozambique Labor Department (1997): 52,919 Mozambicans in the South African mining industry; 29,020 Mozambicans in the South African agricultural sector; and 5,007 in the South African service sector. These figures are not representative of the real numbers of migrant workers as they represent only the officially registered and contracted workers. More realistic numbers could be as high as 900,000 workers, predominantly from the southern provinces of Mozambique.

- Lower profile during the emergency
- Population pressure on land
- Internal resettlement
- Urban overflow (social disruption)

#### Province of Inhambane: Districts of Vilanculos, Govuro, and Inhassoro

The northern districts of Inhambane are highly vulnerable areas, prone to drought, cyclones and flooding. In the last four years, these districts have suffered from two floods, a cyclone, and a drought.

The districts have low population density and limited livelihood strategies based around subsistence farming, small scale fishing, and hunting. The communities in the northern districts of Inhambane are isolated with poor internal access and communication.

The districts were selected to represent:

- Isolated communities
- Poor infrastructures
- Fishing as a livelihood strategy
- High disaster profile
- Lower international agency profile during the emergency

All three provinces have high levels of female-headed households and a strong tradition of male out migration. The Masculinity Index (NIS, 1997) for the three provinces is extremely low; Inhambane 77.1; Gaza 75.6; and Maputo 87.3. Although this cannot be attributed solely to migration, demographers consider that this is the main contributing factor to the provinces' gender imbalance.

#### Field work guides

For each of the issues below, interview guides were used to direct the discussions with key informants. The topics were covered by talking to key informants from the government and local and international agencies working in the districts.

The topics covered under the interview guides include:

- Institutional involvement in recovery activities
- Implementation strategies, including, participation of the communities in decisionmaking
- Gender issues around recovery activities and implementation strategies
- Livelihood considerations
- Impact of the interventions on communities.

PRA tools were used with community focus groups and are described in detail below.

#### a. Institutions

Resource maps before and after the floods were used to discuss the interventions of the various institutions. Additional questions are asked (using the map as a point of reference) about the effectiveness of the institutions in the post-emergency situation. The discussion focused around institutions also provided information about infrastructure rehabilitation – an aspect of the work that seems to have been very important in terms of post-emergency intervention as is shown in the results section of the study. The infrastructure rehabilitation was marked in all areas visited and was generally coordinated by the local government institutions and the NGOs. Discussion of institutions also allowed space for a discussion about intervention delivery; individual/household beneficiaries through to creation or use of associations.

#### b. Livelihoods

The resource maps explored the livelihoods of the community members. General information was gathered about the livelihoods of the communities and the discussion allowed for discrimination of livelihoods by

wealth category. This was done through questioning the focus group about habitation, income-generating activities, farming practices, and savings and credit (traditional and formal).

#### c. Gender

Gender was discussed at the community level using activity matrices, before and after the flood, highlighting control and access to resources. The exercises were successful and generated lively discussions about the changing roles of women. Emphasis in the discussions was put on the control of resources (and not merely access to resources) by gender.

#### d. Impact

Impact is always one the hardest aspects to measure. Using the resource maps and the discussion generated by asking about the post-emergency interventions, we discussed with the community groups the levels of participation and control they had over the interventions. This generated interesting information that will contribute to the debate about participation of beneficiaries in emergency situations. In addition, using the resource maps, we asked the groups about how their lives have changed from one "map" to the other "map" and whether this was brought about through external intervention or internal organization, and whether the changes have been positive or negative.

#### e. Field work experience

The interview guides used for key informant interviews worked well, and people were able to respond without difficulty. A mixture of key informants from the local government, local NGOs, and international NGOs working in the area were interviewed. This enabled the team to understand the scope of the post-emergency interventions that were carried out. There was a wide range of interventions, from institution based (hospitals) activities and infrastructure rehabilitation to community- based interventions that focused on re-establishing livelihoods.

#### f. Community interviews

Resource maps were created with the communities to discuss their before and after situations with respect to the floods. Activity matrices, by gender, examined activities, resource access, and control by men and women before and after the floods.

Individual interviews were carried out with members of the focus groups (for example, 6 interviews were carried out in Chokwe in each of the communities visited) to ask about people's experiences after the floods, touching on all aspects of participation, impact, interventions, relationship with the institutions, and any changes in gender relations.

Livelihood information was crosschecked with existing information from the fieldwork areas (NGOs, Food security and Nutrition profiles, reports before and after the flood, DEC evaluation).

People were willing and able to discuss the issues, and the technique of moving chronologically from the floods to post flood yielded positive results. We found that many of the issues were reiterated from different sources, and we were able to follow through and crosscheck during the five to seven day period spent in each of the areas.

In rural Chokwe, there was very little variety in terms of livelihood strategies; the mapping techniques were adequate to capture the information. In the post fieldwork discussions, it was decided that in Marracuene more emphasis needed to be put on complex livelihood strategies and social and economic differentiation. Marracuene has more access to city markets and more varied livelihood options.

Another conclusion from the post fieldwork discussions was that in the gender matrices it was necessary to probe more deeply about access and control of resource issues. Background information suggests that land tenure is more problematic due to land pressure in Marracuene, raising issues linked to female control of land and produce.

A longer period of time was spent in Inhambane in order to cover the three districts selected for the fieldwork and carry out the key informant interviews.

#### g. Focus groups

Mozambique has a long tradition of using discussion groups as part of a community mechanism for communication and problem solving. Rural communities use this mechanism to transmit information, discuss issues pertaining to the communities and organize for communal work or events. Government services, such as the health service and NGOs, use community groups extensively to carry out their work (vaccinations, child health care, etc.) and achieve consensus (community priorities for development). With the advent of the NGOs in the communities, these discussion groups have become more inclusive, quaranteeing the participation, in particular, of women.

The participants in the focus groups interviewed during the study were invited by the NGOs, in collaboration with the local community leaders, to participate in the discussions. They were selected by the NGOs and the community leaders in order to reflect the experience of the communities. Individual interviews were carried out with members of the focus groups in order to collect more detailed information. We felt that in general the focus groups were representative of community opinion. Information from the focus groups was crosschecked with the key informants in order to resolve any contradictions and explore anomalies. The focus group discussions were always lively, with people openly expressing opinions about their lives, external influences, and changes that had been bought about by the floods. No significant discrepancies were registered within the communities, but there were significantly different experiences from one community to another within the same area. This has been reflected in the findings section of the study.

Government officials were not included in the focus group discussions but were interviewed separately as key informants.

The focus groups were mixed in terms of age and sex, and varied between 7-15 participants. In each of the areas two focus groups were formed to discuss the livelihood issues and the gender aspects of the post-flood interventions. The occupations of the participants were not registered. The members of the groups were largely farmers, as was seen from the livelihood maps produced by the groups.

The focus group discussions were generally carried out in shady spots in the center of the village (habitual meeting areas). In one case (Chokwe), the meeting was held in the garden of one of the participants of the group as the suburb did not have a regular meeting spot for community meetings.

The exercises were carried out in local languages, using diagrams to illustrate livelihoods and the differences before and after the floods. The senior researchers sat in on all of the focus group discussions, clarifying points as they were raised. Meetings were held between the local researchers and the senior researchers at the end of each day to compare notes and discuss the day's findings.

It was not possible, given time and resource constraints, to use control groups during the study. The extensive nature of the impact of the disaster meant that the communities in the areas selected were all affected by the floods. In order to find a control group it would have been necessary to match characteristics of the communities studied with similar communities in other areas of the country; this would have involved resources in terms of funds and time that were not available to the team.

#### Strengths of the research approach

- Some common themes appeared during the fieldwork and were crosschecked in each of the different areas.
- Crosschecking of information was possible given the length of time spent in the area.
- Area specificities were probed.

#### Weaknesses of the research approach

- The specificities of each area may lead to over-attention to detail and the inability to draw out general lessons/best practice.
- The current drought (particularly in the north of Inhambane) may make the identification of postflood lessons more difficult. Care was taken during the fieldwork to try to distinguish between the events; however impact on livelihood strategies may be problematic.

Apart from NGO evaluations of specific emergency programs, ANSA is not aware of any other postemergency research that was carried out to looking at the recovery program and the impact in communities.

Communities were selected through consultation with the collaborating NGOs who have continued to work with the communities since the floods. ANSA provided the NGOs with characteristics and then jointly discussed the selection before making the final decision. The NGOs also helped to make contacts with the communities and requested that people come to discuss the floods and post flood situation with the research team. The areas visited (listed below) were chosen to represent the c haracteristics of the flood-affected areas.

#### Chokwe

- Remote rural areas affected by the floods
- Rural area, closer to roads, affected by the floods

#### Marracuene

- Rural area affected by the floods, with resettlement
- Resettlement area (urban overspill)

#### Northern Inhambane

- Remote rural area affected by the floods with resettlement
- Rural area, resettlement close to road rehabilitation

## **Main Results**

#### 10.1 Institutions

The 2000 floods in Mozambique engendered a significant amount of positive publicity, with dramatic film footage. Emergency relief organizations arrived in force in Mozambique, overwhelming the fragile government's disaster management capacity. Many of the organizations left after the initial emergency relief phase (approximately 6 months). The organizations that remained in country generally had existing development programs or worked through local NGOs to complete the interventions. This led to a more consistent approach to interventions, with the organizations generally committed to the development of the affected areas.

The main actors in the areas covered during the survey were international NGOs working through partners, such as Intermon (Oxfam Spain) working with Farmers Associations; implementing international NGOs such as CARE International in Mozambique, World Relief, Action Aid and Jesus Alive Ministries; and small local NGOs that were either directly supported by the International NGOs, (for example Kulima) or working with their own funds. The local government was also able to contribute directly to the rehabilitation phase with some funds made available from the General State Budget. This money was limited, arrived late, and was generally applied to larger infrastructure rehabilitation projects.

The agencies that intervened in the recovery period worked closely with the local administration leading to a generally positive appreciation by the government of work carried out.

In Chokwe the administration was clearly involved in the plans for the rebuilding of the district and took on a strong coordinating role. One of the reasons for this may be due to the large amounts of capital investment that were carried out in the recovery period, which required close cooperation with all the district authorities to identify priorities for infrastructure development. The collaborative work resulted in extensive rehabilitation of the social and economic infrastructures in the district.

However, in Marracuene, fewer organizations intervened in the post-emergency period, resulting in lower levels of investment in rehabilitation. The complex resettlement issue (urban overspill and internal resettlement) resulted in considerable land pressure and was generally considered to be a government responsibility; the external agencies did not work directly with the local authorities on this issue. Action Aid (a British NGO) was involved with titling of land in order to ensure that women were given rights to the redistributed land. In northern Inhambane, even though the number of intervening organizations in the recovery period was low, there were high levels of coordination with the local authorities. The external agencies met regularly with the local authorities to coordinate recovery, mitigation, and development programs. The organizations interviewed during the field work stated that they recognized the need to continue with collaboration in the post-recovery period due to the high risk of subsequent disasters that require long-term, sustained input to reduce vulnerability. The onset of the present drought further deepened commitment to coordination.

#### Institutional collaboration

The agencies involved in post-emergency recovery activities recognized and worked with the local government structures. In some areas that were included in the field work, collaboration has been institutionalized. For example, in northern Inhambane the coordinating committee meets regularly to discuss the post flood situation. The north of Inhambane continues to suffer from natural disasters and is at present

in the grip of a severe drought. This is no doubt one of the reasons that the coordination mechanism has survived the initial post flood period. In general there was a willingness by NGOs to work under the chairmanship of the district authorities in the recovery period, a situation not necessarily true of the emergency period. This may be for a number of reasons:

- NGOs working in the recovery period usually have a history in the area or have the intention to stay
  in the area for longer than a brief relief effort. It is therefore important to create and maintain good
  relations with the local authorities.
- During the relief period there is pressure both to spend money and save lives. Due to a lack of
  time, often collaboration is one of the aspects of work that is sacrificed. Therefore, if there is not a
  strong, pre-existing coordination mechanisms the majority of the relief agencies will not be
  concerned to try and set one up. However, in the recovery period it is necessary that interventions
  are durable, emphasis begins to change, and collaboration become essential to ensure program
  success.

In the isolated rural areas of Mozambique, the interior of Chokwe and Inhambane, the delivery mechanisms for the interventions were accepted by the communities, and generally consisted of local authorities, traditional leaders and external agencies working together to distribute goods and direct interventions. However, in the more densely populated areas, on the main roads (Chokwe and Marracuene) there was less trust within the communities and between the communities and the local government representatives. People complained of a lack of coordinated responses and suspected corruption. The differences may be attributed to the relative complexity of the livelihoods and livelihood strategies in the different areas and the breakdown of traditional trust bonds in the more urban influenced areas.

In the remote rural areas the communities necessarily rely on one another socially and economically, and livelihood strategies are relatively less complex. Households in these communities generally know about the livelihoods of the different families in the community and are easily able to identify the richer and poorer members of the community. As was stated in Lhate (Chokwe), "we are all the same family, same culture and tradition." Local leaders in this situation are bound by strong ties to the community, creating, in general, higher degrees of trust. However, in the more densely populated areas (usually closer to cities) this homogeneity is not apparent. Households have more diverse livelihood strategies, including trading, and the communities are not as stable. The local leaders are often secluded from the households and are treated with suspicion. Unclear delivery processes and communities' lack of information can lead to distrust and the community feeling as if it were not included in the decision making process. A community member in Chokwe stated, "We just see construction material passing us by, to and fro, to and fro, and never staying with us, it seems to stop in one of the homes of the leaders, who knows!"

#### Institutions and implementation strategies

In general the levels of participation in the recovery period were higher than in the relief period. This will be discussed in detail in subsequent sections. External agency and local government collaboration was generally good, with agencies consulting the local authorities on key issues. In particular there was excellent collaboration on infrastructure rehabilitation where educational and health facilities were all built in compliance with government standards and complied with local authority priorities in terms of service provision.

Communities were involved in needs assessments but the response of the agencies was generally dependent on institutional bias; for example, agencies that were willing to work in the water sector or in the education sector. The final response was not necessarily linked directly to the needs assessments as expressed by communities or the local authorities. Communities were generally involved in delivery of interventions (either through distribution or participation in rehabilitation and construction) but not necessarily involved in decisions about targeting mechanisms. The majority of organizations chose to

deliver higher value assets (cattle, fishing boats, and nets) through farmers, fishing associations, <sup>10</sup> or community groups and not directly to individual households. If associations did not exist there was considerable pressure from the agencies to form groups in order to benefit from the support offered. There are a number of reasons for the choice of delivery mechanism by the international agencies, namely;

- **Logistics**: It is very difficult to deliver high value items to individual households as this requires sophisticated targeting mechanisms that are costly and time consuming.
- **Approach**: Use of associations or community group is seen as a way of obliging communities to organize their own targeting mechanisms and take responsibility for distribution.
- **Perceived added value**: There is a widely-held view within the international agencies that, by working together in associations, fishermen and farmers with low bargaining power and few assets can increase their livelihood security.

#### 10.2 Livelihoods

The agencies present in the three areas during the recovery period were aware of the livelihood strategies of the populations with whom they were working. However, although the agencies and the government authorities were aware of the strategies, this did not always translate into interventions that would help to restore or improve those livelihood strategies.

Agriculture-based livelihoods. In general rural communities that were agriculturally based, with low levels of capital investment or agricultural inputs, were better served, and livelihood strategies were restored rapidly after the floods. Seeds and rudimentary tools were distributed; people resettled and plots of land were distributed for farming. The seeds and tools distribution was well coordinated and adapted to the realities of each of the areas covered. The introduction of new crops was sensitively carried out with extensive consultation and follow-up by the agencies. For example the introduction of the orange flesh sweet potato was widely carried out in the flood-affected areas. The sweet potato plants distributed had been tested for suitability and acceptability before the floods as part of an ongoing food security and nutrition initiative by the Agricultural Research Institute. Work was carried out in communities to discuss dietary uses of sweet potatoes (in particular in infant feeding), and staff from the agencies received training about the sweet potato. As a food security crop with high potential for improving infant feeding, women were particularly involved in the extension work, which included planting techniques and preparation of the potato (with emphasis on weaning foods for young infants).

Animal husbandry. Many households in the southern provinces of Gaza and Maputo and in northern Inhambane (Govuro) lost significant numbers of large livestock. Poorer households lost chickens and ducks. Livestock is an important part of a household livelihood and acts as a hedge against crop loss. Cattle are symbols of wealth and power within the community. The re-stocking of high value animals such as cattle was less common in all of the areas visited. When cattle were distributed, it was always through a formal association or group distribution system. Small livestock were distributed with varying degrees of success. A number of villages were decimated by Newcastle's disease in chickens shortly after the restocking had been completed.

The inability of the government and/or agencies to address the question of asset depletion in the form of cattle loss has meant that the rural communities of Chokwe, Marracuene, and Govuro are significantly more vulnerable than before the floods.

<sup>&</sup>lt;sup>10</sup> Farmer or fishing associations that existed in the area, officially registered as non-profit organizations or in the process of registration. Many of these associations had been created with international NGO encouragement through development programs.

Non-agricultural income sources. Communities reliant on fishing as part of their livelihood strategy (north of Inhambane in particular) suffered from the same constraints identified for the cattle rearing communities. Due to the cost of the capital equipment for fishermen, asset replacement was generally carried out through associations and not individual households. The nature of the distribution process may have long-term effects on the structure of the small scale fishing industry. People interviewed in these communities described fishing as a household activity before the floods; however, with the association-bias of organizations, households began to work together in order to access the boats and nets offered. It is not clear whether the associations will continue to exist in the long-term or were merely convenient distribution mechanisms.

Credit and savings. Generally in emergencies there is little emphasis on credit and saving programs, which are seen as development initiatives. However, there were some interesting examples of how organizations supported livelihoods through existing savings and credit programs. In Chokwe, an NGO called World Relief has a well-established small credit scheme. After the floods, cash grants were given to clients in order to restock their businesses and begin repayment of the loans. The micro-finance scheme supported by World Relief has a specific female focus (supporting female-headed households); therefore the grant scheme particularly benefited women. The intervention was highly successful as businesses were kick-started and the debtors did not default on their loans to the World Relief Fund. Other organizations gave cash grants to supplement the distribution of construction material. Credit has also been extended to fishing communities in Govuro, although only a minority of fishermen has taken up the loans through the fishing association.

**Skills training and alternative income sources**. In all the areas visited this was the weakest area of intervention. Post-emergency training and capacity building was minimal with very few organizations working with the communities to identify existing skills for re-skilling, marketing opportunities, or alternative income sources. It appears that interventions to tackle these issues are seen as the prerogative of the development programs. This resulted in missed opportunities of restoring and enhancing livelihoods for the affected communities. For example the extensive infrastructure rehabilitation did not maximize impact on the communities by using intensive labor-based construction, skills of local craftsmen/women, and the creation of skills inventories for future use. This may have been due to the lack of standard contracts with social clauses including the use of labor-intensive techniques rather than equipment. The National Roads Administration is considering introducing social clauses into all road building contracts in order to maximize the impact on local communities.

#### Highlighted interventions

Infrastructure rehabilitation and construction. One of the major areas of intervention in the recovery period after the initial emergency was infrastructure rehabilitation and construction. The extensive nature of the infrastructure investment was possible due to the large amounts of money donated to Mozambique. Communities readily identified social infrastructures as priorities post-floods, both in cases where social infrastructure was destroyed and also in areas where schools and health centers had not previously existed. Remote rural communities (for example in Guevara and Late) identified roads and bridges as major priorities post-floods. This was confirmed by the NGOs and the communities interviewed during the field work. Additional facilities were usually provided due to the influence of the local district authorities (Education and Health) in accordance with previously identified priority areas and the human and financial resources available to staff the new facilities. Building roads and bridges was always carried out in coordination with the local and provincial authorities in accordance with provincial and district plans.

In all of the areas visited during the research, it was clear that this was one of the main positive outcomes of the devastating floods.

**Social infrastructures.** The areas affected by the floods were poorly served by both the health and education network before the floods. The floods destroyed many existing buildings that were often made from traditional material. During the recovery period, the local authorities and the communities coordinated

with one another to renovate and construct schools and healthcenters. This was seen by communities as an important asset for future development. Mozambique has one of the lowest literacy rates in the world and an extremely high infant mortality rate. The provision of these basic social infrastructures, plus the the local authorities' pledge to staff them, is very important.

#### Box 10.1: Chokwe District: social infrastructure development

<u>Education:</u> 249 new classrooms were built during the recovery phase. In total, 101 schools were rehabilitated and constructed, and equipment for the schools provided. An additional 4,500 children are now at school in the district.

<u>Health</u>: 2 new health centers were built with the prospect of one more. All the damaged health centers were rehabilitated and a new maternity block was built. The rural hospital and the hospice were also rehabilitated with recovery funds.

Commercial infrastructures. The floods destroyed vast tracts of roads and bridges. In the government Poverty Reduction Action Plan (PARPA), isolation is seen as one of the major contributing factors to rural poverty. Rural communities in the south were cut off from markets, social services, and relief efforts. During the recovery period funds were used to rehabilitate roads and bridges and improve access to the remote rural communities. The majority of the work was carried out in coordination with the National Roads Authority, the provincial public works departments, and the district administrations. Funds were provided by donors. NGOs were not as involved in these interventions, although in the north of Inhambane and Gaza, part of the tertiary road network was restored by international NGOs.

There were some lost opportunities to maximize the impact of infrastructure works in terms of use of labor intensive methods, creation of off site jobs, and skilling of local communities. This is being looked at by DFID with the National Road Authority as part of a mitigation strategy where standard contracts for road works will ensure the maximum use of local labor, take into account gender, create the maximum number of off-site jobs for the elderly and the disabled, leave skills in communities as the roads pass through, and reduce the risk of HIV/AIDS transmission. The objective is to produce a viable labor-intensive standard contract with social clauses, enforceable by local authorities, as part of a national emergency response/recovery strategy. This program is likely to be piloted in the drought-prone areas of the country.

**Habitation**. During the recovery period one of the most positive interventions across the board was the provision of housing for the affected populations. The general housing stock was improved in the hardest hit areas. In the towns and villages closer to the main roads, housing was generally made from conventional material blocks and tin roofing. In the rural areas traditional housing material was provided (thatch and poles) with tin roofing. Beneficiaries in Lhate (Chokwe district) stated that the tin roofing was extremely important because it reduced insect damage to the poles and wall thatching, which cut down on housing maintenance and improved their longevity. In all of the areas visited, all families that had lost their homes have received improved housing since the end of the floods. There were delays in the construction of houses from conventional material, but at the time of the field work, the majority of households had moved into their new homes. In northern Inhambane, Intermon were improving the houses by adding latrine blocks to each home. Families benefiting from improved traditional housing had received materials during the first six months after the floods. The areas visited for the field work were largely rural areas, and there appear to have been very few problems in terms of households not being provided with housing. However, this was not the case in urban areas or in resettled areas close to cities, where there were numerous problems linked to households not wanting to relocate; or relocating with only part of the family; building delays and substandard housing; and lack of planning for sewerage, rubbish collection, and infrastructure provision.

**Participation.** There was no standard plan for housing construction. Some NGOs required that communities organize themselves to build houses using a rotating system and mutual support. For example

in Marracuene, Action Aid<sup>11</sup> provided all of the housing materials, and the community was expected to provide labor to build each others' houses. The houses were made from traditional material. In other areas construction firms were hired to build the houses with a community housing committee formed to supervise the works (for example, Caritas in Chokwe District). The houses were made from conventional material. In northern Inhambane households were provided with materials and cash in order to pay for labor. This was considered, by the beneficiaries, to be a good mix of support as it allowed people to decide on the way they wanted to construct, how quickly and who to employ. One of the elderly female beneficiaries in Govuro stated that, "with the money I was able to complete my house, I had the material but without any sons or a husband I could not build." This allowed a certain level of control and choice over their lives.

Some of the common problems that occurred:

**Building standards and dimensions.** In contrast to the education and health sector there are no standardized plans for low cost housing. The type of housing provided was largely decided by the NGOs and external agencies and was dependent on the amount of money available. Houses made from conventional materials required approval from the local authorities. However, there were cases of houses already constructed that were rejected by the authorities, and the construction firms were required to change the dimensions of the rooms before the houses could be inhabited. Houses made from traditional materials were generally built by the communities and therefore conformed to traditional standards. There was little attention paid to flood resistance in terms of building materials or design by either using conventional or traditional materials; the main hedge against destruction was location, i.e., on high ground.

**Sanitary facilities.** Surprisingly, many of the agencies failed to take into consideration sanitation facilities, and houses were rebuilt or constructed without latrines. This is being rectified in Govuro where Intermon is now building latrines and carrying out an education campaign.

None of the new housing complexes that were built to house displaced populations contemplated alternative low cost sewerage options, such as septic tanks. Given the period of time between the floods and the building of the new suburbs, this constitutes a missed opportunity in terms of durable sanitation options for the new resettlement areas.

**Planning.** Land for new settlements was allocated by the municipal or district authorities. The criteria for land distribution were based on safety (highlands), provision of social and commercial infrastructures, and availability. In effect, new villages were often created with radically different settlement patterns. In the rural areas in Inhambane, households live on isolated homesteads with considerable distance between them, while in the new areas, villages are formed from clusters of houses and social infrastructure. Resettlement raised a number of issues for the displaced populations.

**Displaced populations within a district**. Many of the resettled populations have had to move a considerable distance from their farms, as was seen in Marracuene and in northern Inhambane. This has led to the households taking one of two options; refusing to move and maintaining their homes in the lowlands but not receiving any official support; or living in the resettled areas and building temporary shelter near the farms during peak agricultural work periods. Two years after the floods, this situation is still apparent and may be the basis of a new type social production. When questioned, the families in northern Inhambane stated that they preferred to keep the houses in the resettled areas as there are also schools and health clinics for the children and sick members of the household. They recognize that these facilities will not be provided in the lowlands to dispersed homesteads.

<sup>&</sup>lt;sup>11</sup> Action Aid is a British NGO that has worked in Marracuene for 10 years and was active during the emergency and the recovery periods.

<sup>&</sup>lt;sup>12</sup> This occurred in the new suburbs built for displaced people in Maputo city.

Displaced populations from the city to the rural areas. In a reversal of the above mentioned situation, the populations resettled from the city of Maputo found themselves with more space and privacy than previously experienced in the overcrowded suburbs. This was mentioned as a positive aspect. One of the women in Mumeme stated, "we are better here, we have space, there are no criminals and the girls dress more modestly. We also have better latrines. I am pleased with the move." However, these families were faced with reinventing livelihood strategies; becoming farmers instead of petty traders; and social disruption with the male members of the household staying in the city during the week and only returning home at weekends in order to maintain jobs and other inc ome earning opportunities. The majority of households in Marracuene was pleased with the new housing arrangements and felt that the fresh start may help to create a community spirit not apparent in the city, where crime was a major risk to household livelihood security.

**Resident populations losing land to displaced people.** In both Chokwe and Marracuene the host communities had to absorb displaced and affected households. However, the reaction to the disruption was different in the two areas.

In Chokwe, villagers from a neighboring area were seamlessly absorbed into the village of Lhate. Houses were built for the newcomers and land was distributed. When asked whether this has caused any problems, the interviewees said that the newcomers were "family." "We speak the same language, have the same surnames and the same customs." When asked further about the problem of land, they merely waved at the surrounding countryside and said there was plenty to go around.

In order to resettle families from flooded suburbs in Maputo, land in Marracuene was allocated for new housing schemes. The land had previously been used by resident populations for farming. Although standard compensation was given to the farmers for the land, many were not satisfied. For the resettled population it is also difficult to find land for farming in the area. They stated that they were "borrowing" land from residents as they have no farm land of their own, which appears to be a type of sharecropping. Initially in the resettled areas, resident families did not benefit from new housing, which created conflict within the communities. Kulima (a national NGO) decided to expand the re-housing program to include all affected residents in the settlement areas.

**Food security.** The introduction of short-growing seasonal crops by NGOs and farmers associations already working in the affected areas was successful. In all of the areas visited during the field work, orange flesh sweet potatoes had been distributed and harvested by the affected populations. Orange flesh sweet potato is being promoted in Mozambique as part of the fight against Vitamin A deficiency, which lowers immunity to disease and can cause blindness. The ability of NGOs to follow-up the distribution of new crops with extension services and nutrition counseling was crucial to the success of the initiative.

The seeds and tools distributions that carried through from the relief period into the recovery period were widely acclaimed as successful by the beneficiaries and the NGOs working in the distribution chain. The Ministry of Agriculture and Rural Development was involved in the coordination of this initiative. Beneficiary lists used for food distribution were used as a basis for the seeds and tools program. In households of more than one wife, generally, tools were distributed to each adult woman. Where this did not occur there were serious problems, as women of polygamous marriages all have their own plots to take care of and need independent means to farm.

One of the key household food security strategies in the Gaza and Inhambane is livestock rearing. Livestock acts as a hedge against bad times and a critical element of social capital for the families. With the loss of nearly all the cattle in the worst hit areas, this strategy was severely compromised. The loss of cattle has increased the vulnerability of rural communities to future disasters.

**Health and sanitation.** Water contamination was one of the major problems immediately after the floods. The water restoration work continued into the recovery period and was mainly led by organizations that were involved in the water sector before the floods (for example, CARE in northern Inhambane). Efforts

were redoubled to provide water to the resettled communities in order to encourage the families not to return to their previous homes. In northern Inhambane some of the water points initially opened during the recovery period are now non-functional, having run dry during the drought. In other areas, for example in Chokwe, rapidly established water points that had not involved community negotiation are not in use. In general access to water in the new resettlement areas has been adequate and the cleaning of already existing wells was effective.

One of the health measures introduced during the recovery period when people returned home or were resettled was the introduction of bed-nets as an anti-malaria measure. The head of World Relief in Chokwe stated that over 80 percent of households are still using the bed-nets and that demand has grown for the purchase of these items over the last two years. Initially in the relief phase after the floods, one bed net was distributed to households, and as was pointed out in the DEC evaluation often meant that men would sleep under the net and women and children would be unprotected. In subsequent programs the agencies distributed (or encouraged the buying of) two nets in order to overcome this problem.

#### Livelihood issues during the recovery period

**Asset depletion.** During the floods the majority of affected families lost all of their household goods. During the recovery period these assets were, in general, not replaced, leaving the households more vulnerable to subsequent disaster episodes. <sup>13</sup> Due to the drought (2001/2), many households are now totally dependent on relief since traditional coping mechanisms are not available, based on sale of assets and mutual support within the communities.

**Cash distribution.** A number of cash distribution schemes were piloted after the 2000 floods, namely by USAID, CARE, and World Relief. This mechanism shows considerable promise in terms of allowing people to recover businesses and assets. The introduction of choice for affected populations (how to spend the money) could be an important element in restoring confidence after devastating events. In specific circumstances this could become the intervention of choice in the future.

Complex livelihoods. Communities with complex livelihood strategies, such as urban households, semirural and fishing communities, are not generally as well catered for in the shopping list strategies used by donors. These communities often lose out as the types of interventions needed to support or restore their livelihoods are dependant on significant investment and/or local economic recovery (petty traders, craftsmen/women). Many agencies, even during the recovery period, do not have a logistical system that can cope with the needs of varied livelihoods. For example, in fishing communities that were devastated by the floods, the needs will range from boats with engines, nets and fishing equipment, utensils for fish preparation, bicycles to sell fish in neighboring areas, salt, drying racks, etc. (Govuro, northern Inhambane). As mentioned by one of the members of the fishing association, "each family lost everything in the floods, but we all lost different things." The lists and the individual household demands are detailed and expensive. Furthermore targeting mechanisms are complex and many agencies are not sufficiently skilled to manage the process. In a more rural area, basic livelihoods can be minimally restored through seeds and tools programs, and road building to support commercial linkages and longer-term investment in extension activities and income generation.

The difficulties in responding adequately to complex livelihoods may be another plus for a cash injection that could be used to kick start affected communities, allowing households to replace lost equipment and goods without the need for complicated targeting strategies.

<sup>&</sup>lt;sup>13</sup> See above section on asset depletion for reasons that external agencies generally do not replace high value assets to individual households.

**Land allocation.** As mentioned in the previous section the question of land allocation and resettlement was one of the major livelihood issues faced by the population interviewed during the field work. Two years after the floods a number of these are still not resolved, namely the lack of farming land for resettled populations and the problem of families that have not taken up options on housing situated far from farmlands.

**Social capital**. Education and health facilities were greatly improved, and the post-flood period provided capital expenditure that is otherwise difficult to raise through development programs. In the medium - to long-term, this will improve the social capital in the affected areas through improved health status and educational opportunities. There were some missed opportunities in terms of improving the skill base in the remote rural areas through the infrastructure programs, which should be addressed in contingency planning for disasters in the country.

Access to remote rural areas will, without doubt, improve food security in the rural areas. This will have a long lasting effect on household livelihoods as well as improving access for relief agencies if the area is affected by subsequent disasters

**Habitational security** of the affected households was generally higher after interventions in the recovery period. Although there were problems with building standards in some cases, in general all the people interviewed were satisfied with the new housing provided. There were missed opportunities to improve sanitation and planning (particularly relevant in the peri-urban areas where sanitation, drainage and sewerage were generally ignored).

#### Box 10.2: Gaza Province - Chokwe District: Lhate Village

Villagers in Lhate were evacuated during the floods and returned to their homes after the flood waters retreated. The remote rural community relies on small-scale subsistence farming and trading of agricultural products in good years. After the war, a number of families had invested in cattle.

During the recovery period, after their return home, the people of Lhate benefited from housing materials, seeds and tools, and basic domestic utensils. Small livestock (chickens and ducks) were also distributed, although the chickens died of Newcastle's disease during the first year.

Vukoxa (a local NGO for the elderly) helped the community set up a farmers' association, including the elderly of the village. While the association was provided with cattle for ploughing and breeding, individual households were not provided with livestock to replace cattle lost during the floods. The village also benefited from a new school and health post.

In general it is probably fair to state that the people of Lhate benefited from post-emergency interventions in terms of habitational security and infrastructure development that will bring longer-term benefits for the population. However, this poor rural community is without doubt poorer, and households have reduced options in terms of coping strategies.

Optimism rests with the ability of the villagers to work together in the newly formed associations and take advantage of the social and economic infrastructure now available in the area.

#### Box 10.3: Maputo Province: Marracuene District

Marracuene District lies 30 km from Maputo city and received displaced families from the flooded areas of Maputo as well as resettling families living in the low-lying areas of the district.

Families living in Marracuene before the floods were small farmers, fisherfolk and petty traders, taking advantage of the proximity to Maputo city in order to sell farm produce and fish. Many of the males in the community worked in South Africa or Maputo and would send remittances home to their families. Remittances continue to be one of the main post-flood livelihood strategies. After the initial relief period, many of these families were resettled on highlands at a considerable distance from their farmlands. The fishing families received some support to restart their activities but expensive equipment for deep-sea fishing was not replaced. Many of the new settlements are close to the road and therefore provide trading opportunities. The men have returned to their migratory labor patterns. Livelihood strategies have not changed radically for this group, although many are now spending only part of their time in the new houses, and the rest in small dwellings on or near the farmlands. This has made questions of childcare, education and health care more complex as all these services can only be provided in the new settlements. The occurrence of the drought immediately after the floods means that it is difficult to judge whether agriculture will be re-established on the scale previously seen in the district, or whether the families will take advantage of other livelihood options brought about by the proximity to the road.

Families displaced from Maputo city faced considerable challenges in their new environment. The majority of the families had survived in Maputo through petty trading and daily labor. Disease incidence was high, as was the rate of criminality. The households did not have links with the rural areas and did not practice urban farming. Men worked in the factories, the security industry, or carried out jobs for a daily wage. In the resettlement area, the families were lifted out of the overcrowded conditions in the city but were placed in an area where fewer livelihood opportunities existed. Many of the women have "borrowed" a plot of land and are beginning to farm. The men have not found work in the area and generally live in the city during the week and return on weekends. The livelihoods of the city dwellers begin to look like the livelihoods of the Marracuene residents.

The considerable rapid social changes that have taken place in the district are recognized by the Administrator of the district and the NGOs working in the area with the different populations. In the next few years the management of this change will be crucial for the stability of the population. The resettled urban populations stated that they were happy to be in a crime free environment and felt that the commitment to social organization was higher in the new areas than previously experienced in the inner-city suburbs. These attitudes indicate that with careful management, the transition could be positive.

#### Box 10.4: Inhambane Province - Govuro District: Nova Mambone

Communities in Nova Mambone were resettled onto higher ground. Previously their livelihoods had consisted of farming, fishing, informal trading, handicrafts, brewing of traditional alcohol, wood cutting and charcoal making, working on the salt flats, and livestock (cattle). The women did the agricultural work, the trading, and the production of the traditional alcohol. Men worked on the salt flats, fished, and kept livestock.

After the floods, the majority of the population received improved housing but had lost their livelihoods. Fishing activities have declined, and farming has been difficult due to the drought. Because of a lack of money in the economy, petty trading has not been revived. The families are mainly surviving on food for work projects two years after the floods. Women continue to try to farm. And some are beginning to keep chickens again. Some of the women said they had started a new business of selling meat from game hunted by the men. Men are unable to find work or alternative income sources so they work on the roads in the food for work programs; they no longer have boats or cattle, as they were lost in the floods.

#### Box 10.4: Inhambane Province - Govuro District: Nova Mambone (continued)

The positive aspects of the recovery process are that they live in areas that are more secure and people are less vulnerable to future flooding. There has been considerable investment in the economic, commercial and social infrastructure, and the road building has bought greater access to previously isolated areas. Some very remote areas are now reachable by boat, and the ferry has linked two potential markets. The district now has electricity, considered to be an important development step. The improved housing has been very important, as people now have greater access to social infrastructure and water supplies. The attitude of people has changed and people are less aggressive, they are pleased with the new plots and want to maintain the new environment in which they live.

#### 10.3 Gender

External agency driven recognition of women appears to have led to some changes in some of the areas visited. This was particularly evident in Chokwe where foc us groups and key informants claimed that gender relations had changed since (and due to) the disaster. We were given a number of examples from community members and agencies about the changes that have taken place. A member of the Lhate community group said that "previously women would not sit with us, on chairs, and discuss these issues, now they are with us and we are happy to listen." They said that this had come about because of the outside influences (when they were in the camp for displaced people) and through the visits from external agencies that showed them that things did not have to be as they had always thought with "men and women living separate lives, eating separately and working separately." The District Administrator said that women were more willing to take up the offers for training and forming of craft associations. He stated "they trust each other more than men and are productive when they work together." Although it is probably true that the floods merely provided a defining moment in a situation that was gradually changing, people strongly believe that the floods brought about a shift in gender relations.

It is clear the external agencies pushed the gender agenda to cause change. Housing committees to supervise the construction works were formed with obligatory female participation, and in some cases, leadership (Caritas, Chokwe). The insistence on associations as delivery mechanisms for aid also favored female participation as the women were more willing to give time to association ac tivities. Some of the training courses held in Chokwe city for craftsmen insisted on female participation, and there is now a female carpenters association in the city.

In Marracuene, an area less isolated than Chokwe, people did not believe that the floods had brought about changes in gender relations. One of the elderly men interviewed in Marracuene stated that "things (gender relations) have been changing here for years, for the younger generation, in my generation we are too old to change." They recognized that changes have gradually occurred in the district but believe that this has been brought about through necessity (male migration) and some support from the local authorities and NGOs on issues concerning land titling. In Marracuene land titles were issued to families and not exclusively in the name of the male head of household (Action Aid – Marracuene).

#### Sustainability

The sustainability of the changes in gender relations will depend on educational opportunities offered to women. The Director of World Relief in Chokwe stated that "changes in the status of rural women is changing as they have access to education, either through formal schooling or through capacity building, this is the way to increase their status in the communities" (World Relief, Chokwe 2002). Women, at present, are extremely disadvantaged with high levels of adult illiteracy and high female teenage dropout rates from schools. In the recovery period, these issues were not explicitly tackled by agencies. However, there were some examples of long-term thinking by the agencies in the implementation of the activities that would influence gender relations, for example:

Joint titling of land

- Houses registered in the name of the couple or the female in female-headed households
- Women's obligatory participation in construction committees
- Investment in capacity building for women

#### 10.4 Impact

As previously stated, in the areas studied, local authorities were able to maintain a certain level of coordination of post-flood interventions through committees and regular meetings with external agencies. However, the balance of power was always with the agencies. The commitment to the coordination measures in the post-recovery period is due to the philosophy of the agencies involved and not necessarily the organizational ability of the local government. The exception was in Chokwe where in the post-emergency period, the local government maintained a level of control over the process due to the massive investment in the irrigation scheme and the economic infrastructures that require governmental permission and oversight. However, in general, the local government does not have the resources or experience to put into place mitigation and preparation strategies. The sense is of fragility, systems that are not backed by strong policies (or resources) and are dependent on the goodwill of the external agencies. There is a need to capitalize on positive experiences of coordination and generally good donor impression to build robust institutional mechanisms for disaster management.

Some policy issues have been bought to the forefront during the recovery period and could form part of contingency planning for future disasters:

- Intensive infrastructure-based works for disaster mitigation
- Seeds and tools policies
- Cash compensation
- Land tenure issues
- Urban planning

#### Livelihoods

In terms of the impact on livelihoods, asset depletion was the most negative factor not tackled in the postemergency period. This is extremely serious due to the fragile nature of the rural economies. Increased social capital was the most important positive aspect and was achieved through the rehabilitation and construction of social infrastructures, which provided access to schools and health facilities. There are some indications that some of the new social structures created (associations, community committees, and resettlement areas) will strengthen the safety net for future disasters, but it is too early to state categorically that this will be a lasting effect of post-emergency interventions.

#### Participation and communication

Beneficiaries continue to be victims of a lack of information about issues that concern them and their families. The situation is tolerated as people have very low expectations and very little awareness of possible rights to information. Communities were never informed about the amount of money offered to their communities and were rarely informed about what they could expect to receive. The lack of information causes passivity and a lack of critical faculties in the recipients; they are grateful but not sure whether they have received all that is available. For example people were often called to meeting to be counted and put on lists, but not told what for; there were whisper campaigns in Chokwe about the distribution of money that are still carrying on two years after the distribution. Nobody in the communities visited was aware of the full picture. The lack of information led to a sense of powerlessness and dependency.

The problem originates in the lack of transparency from all the agencies involved, both government and NGOs. NGOs do not generally reveal their budgets to the local government; the local government does not share financial information with the NGOs; the central government does not reveal the amounts sent to the local government; and, nobody tells the recipients about the possible goods and funds that may be

available. Beneficiaries are generally asked to make a shopping list without knowing the amount that can be spent or the range of goods available. The weight of power over information rests squarely with the "giver" and not the "receiver."

Participation remains in its infancy and generally consists of providing a basis to build participation in committees and compliance with a set of rules decided by external agents. For wider participation to take place all the elements involved in decision-making need to strive towards power sharing, including sharing of responsibilities, information, and resources. In the words of one of the beneficiaries in Chokwe, "we were asked to stand in queues to leave our names, we didn't know what we were queuing for, just left our names and waited."

#### **Targeting**

In the initial recovery period very little specific targeting within communities was carried out due to the nature of the disaster (blanket damage over large tracts of land). Subsequently, organizations began to target the most vulnerable groups; the elderly, the very young, and the homeless.

The livelihood analysis carried out did not lead to the targeting of the poorest households. This may, once again, have been due to the nature of the disaster where the floods indiscriminately destroyed all homes and assets, and unlike in a slow onset disaster (drought) the richer households were not able to resist the devastating effects of the event. Although the inequality rate as represented graphically in an analysis of the determinants of poverty carried out by the Ministry of Planning and Finance (MFP, IFPRI 2002) indicates that there is some level of discrimination between better-off households and poorest households in the areas studied, the ratio is still low and probably would not warrant expensive targeting mechanisms.

## Preparedness and mitigation

**Agencies (national and international)**: Many of the agencies involved in the post-emergency phase of the disaster have established contingency plans including reinstating emergency departments within the organizations; training of staff; and establishing written procedures for emergency response. Two years after the event agencies were still sensitive to issues concerning emergencies; however, as levels of funding for emergency contingency begin to wane, they may not be able to support the measures they have put into place (i.e. funding of emergency officers, regular training updates for staff).

**Local government**: The four District Administrators interviewed during the field work were enthusiastic about the coordination and collaboration that was apparent during the post-emergency period. In northern Inhambane the coordination mechanisms still exist and the main agencies meet regularly. However, it appears that there is still much to be done to increase the capacity of the District Administrations to prepare for future disasters. The overall impression is that although the local government maybe aware of the need for contingency planning there has, to date, been little real capacity building to support the good intentions.

**Communities**: Communities were able to state clearly the safe areas (above flooding) in the vicinity of the villages. They were also clear that they would respond to flood warnings in the future. However, in the areas covered by the fieldwork, no agency was working with the communities to carry out vulnerability assessments on which to base mitigation plans. Questions of mitigation were not raised by the communities who saw themselves as victims of the "acts of god" and not as active players in the prevention of future disasters. The only exception to this was found in Nova Mambone where environmental work is been carried out by the communities to prevent erosion.

# **Examples of Good Practice**

#### 11.1 Coordination mechanisms

Coordination between the local authorities and external agencies was seen as one of the positive aspects of the post-emergency period by all key informants. Agencies felt they were able to reach more affected people, reduce duplication, and increased accountability by working together. The challenge now is to strengthen and institutionalize the relationship as has happened in Inhambane. More sharing of information on budgets and planning with local authorities would begin to create capacity in the local authorities to plan and implement emergency plans.

The preparation of standard beneficiaries lists in collaboration with the external agencies, the communities and the local authorities was extremely important and a step towards transparency. This was achieved by Action Aid and the local authorities in Marracuene and Manhica. Time was taken to ensure the accuracy of the lists and this proved to be extremely important. The list was a consensus list used by all agencies and government and regularly updated for the resettlement of the population

# 11.2 Delivery mechanisms

Short-term delivery mechanism or long-term social changes? Many external agencies, outside of the government and communities, insist on collective distribution mechanisms for capital items, for example, cattle. Households generally needed to be part of an association or a trust group to receive livestock. In the area of housing construction committees were formed to allocate, inspect and implement the work. The external agencies generally insisted on a gender balance in decision-making positions. It is difficult to judge whether this will result in new social grouping and ways of working in the communities or whether the communities will return to previous social organization. However, from the field work carried out beneficiaries saw the changes as positive and had the added value of knitting the communities together after the disruption of the disaster.

#### 11.3 Gender-sensitive land tenure

One of the best practices highlighted in the field work was the insistence of agencies to register land and housing in such a way that women's rights were recognized. This is extremely important as a first step towards increasing women's habitat ional security.

#### 11.4 Existing standardized architectural plans

For schools and health posts, this meant that reconstruction and construction of health and education facilities was quicker, standardized and less likely to result in inadequate buildings.<sup>14</sup> This was not true for the construction of houses and resulted in time and resource wasting.

<sup>&</sup>lt;sup>14</sup> The Ministries of Health and Education have standard drawings and specifications for schools, health posts/centers, and hospitals. Agencies were able to obtain the plans at the provincial level.

# 11.5 Infrastructure rehabilitation

Most of the infrastructure rehabilitation was carried out using conventional material and high quality engineering works. This helped to ensure good quality structures and therefore sustainability. In the recovery period this is extremely important, when value for money is important and there is more time to contract the works out professionally.

# Lessons Learned

#### 12.1 Institutions

Coordination is essential during emergency periods, and organizations generally will form alliances in order to deliver relief. However, in the post-emergency period, the need to fulfill individual agency agendas supercedes the need to coordinate. In Vilanculos, the mechanism for coordination has been institutionalized and now is aiding the drought relief activities in the province.

Best placed NGOs are those already working in an area. If "new" international NGOs can establish relationships with agencies already active in an area, the likelihood of the interventions having a sustainable impact is much higher. Time should be taken in the recovery period to identify partners, establish relationships with the local authorities, and identify key capacity building needs. The laying of firm groundwork will pay dividends in terms of the quality of the intervention.

Missed opportunities for capacity building were evident when discussing with communities the implementation of interventions in the recovery period. This was true of both capacity building within communities and for the local authorities. The transfer of skills was often not apparent in the design of interventions, where output-driven agendas focused on the houses, the health center, or the wells. By not involving local authorities in budgetary and planning processes, many of the District Administrations emerged from the floods with little or no knowledge of how to face the next disaster. These issues need to be seriously addressed by agencies intervening in post-emergency situations and should become part of a standard package of interventions.

#### 12.2 Livelihoods

Although asset loss is recognized as one of the major problems faced by households post-emergency, there is still reluctance among agencies to replace capital items for individual households. Capital items were distributed to associations or groups of households but generally not on an individual basis. The one example where capital was replaced directly, e.g., cash distribution in Chokwe, the results were positive; households were able to restart businesses and repay loans. Further discussion about the barriers to asset replacement in developing countries would be valuable. The same barriers do not exist in developed countries where the insurance industry is based on the recognition of the need to replace items lost, damaged, or stolen.

In the recovery period communities benefit from institutions that are prepared to invest in the medium to long term, i.e., health, education, and communications. Agencies involved in recovery period activities need to take into account the impact and sustainability of their activities and need to look beyond immediate needs. The agencies need to be skilled not only in emergencies but also in development in order to use resources effectively and efficiently.

Recovery interventions should take into account the importance of social capital and explicitly work towards enhancing social capital in affected communities. The researchers note the following positive examples from the field work: in the new resettlement areas of Marracuene where residents' committees were beginning to organize the "new" communities; in the associations formed by Vukoxa to guarantee the care of the elderly within the community; and in the farming associations formed in Nova Mambone to encourage innovation in farming practices. These measures may change and improve the social safety net available to households,

if they are sustained after the initial input from external agencies. The building of schools and health posts with recovery money also positively reinforces social capital in previously under-resourced areas.

The lack of transparency and sharing of information creates a culture of passive acceptance and a climate of misinformation. During the 2000 floods, this did not result in major conflicts but potentially this is an explosive situation. Agencies involved in post-emergency intervention should explicitly recognize the need for improved communication with beneficiaries and take measure to promote a culture of openness.

Breaking the isolation of the rural communities through the provision of roads and bridges may be judged at a later date to be the single most important, long-term achievement of the post-emergency interventions. The importance of infrastructure construction and rehabilitation should not be underestimated when preparing contingency plans and developing a set of post-emergency interventions.

#### 12.3 Gender

In isolated areas the influx of new ideas introduced during a stressful period seem to have changed some of the social behavior patterns, due probably to increased exposure to other ideas and the insistence of the external agencies in specifically targeting women. New patterns have been generated. In areas such as Marracuene that were not as isolated and with more general exposure to external influences any changes in gender relations in recent years were not attributed to the emergency or the recovery period. However in rural Chokwe exposure to outside ideas was seen as fundamental to change.

# 12.4 Impact

The 2000 floods in Mozambique demonstrated clearly that it is easier to make an impact and carry out extensive recovery period activities when the disaster is high profile and the amount of money donated to the affected populations is large. In lower profile emergencies all the donated money is usually absorbed during the expensive relief period, leaving little room for maneuver in the recovery period. This was not the case in Mozambique where resources were pledged and have continued to arrive over the two year period post-floods.

One of the main factors contributing to poverty in Mozambique has been identified as isolation <sup>15</sup> leading to lack of social infrastructure and restricted economic opportunities. The improvement in the infrastructures after the floods has led to real changes in household livelihood security.

Although asset loss was a serious blow for households the improvement in the houses of people displaced through the floods has had a lasting positive psychological effect on the beneficiaries. Without fail, people were appreciative of the improved living conditions.

True participation of affected populations continues to be a goal worth chasing but not yet reached. In the recovery period there is more time to allow for consultation. Consultation improved the nature of the interventions in this period, but participation leading to empowerment was rare, mainly due to the lack of transparency and equity between negotiating bodies. Government and the agencies hold the balance of power and are not willing to openly discuss development needs and the resources available to carry out the interventions.

<sup>&</sup>lt;sup>15</sup> PARPA – Poverty Alleviation Action Plan and the Mapping of Poverty in Mozambique. Ministry of Planning and Finance.

# **Questionnaires Used in the Field Work**

#### **Guide for Institutions**

In1. Which institutions played a key role in the recovery period?

Consider the relative importance of the different institutions. For example:

#### Institutions

- District administration
- District directorates: health, education, social action
- INGC District delegation
- NGOs working in the district
- CBOs in the district (OMM, OJM etc.)
- Churches
- Any informal institutions savings and loan, labor unions, etc.
- Private sector

Direct questions to the institutions about their activities

Name of Institution/Description	Activities during the emergency	Activities in recovery period

In 2. Did the institutions function well during the recovery period, in terms of addressing the needs of the affected populations? Are there differences between the institutions? If so, describe them. What are the reasons for such differences?

- 2.1 Does the institution still have a presence in the district?
- 2.2 Did the programs or interventions change during the post-emergency period?
- 2.3 What led to the changes?
- 2.4 Describe current programs.
- 2.5 What are the population's needs at the present time?
- 2.6 Is someone addressing those needs?
- 2.7 Are there links between the institutions in the zone how do they collaborate?

In3. Have the institutions created an opening for popular participation during the project cycle? Have the institutions undertaken any advocacy work? Or have they helped populations to gain access to resources?

Interview institutions that still have a local presence - take care to avoid repeating questions that have already been asked.

#### Institutions

- 3.1 Describe interventions carried out and how they were selected.
- 3.2 Describe how the priorities were chosen.
- 3.3 Describe the implementation process.
- 3.4 Was there coordination between the institutions involved? Give positive and negative examples.
- 3.5 What was the most important aspect of the interventions?
- 3.6 What aspect of the interventions is still functioning?

In4. Have the external interventions created local preparedness, response and recovery capacity?

**Institutions**: (Select the key institutions using the information in the Venn diagram)

- 4.1 Describe your institution's response and preparedness plans.
- 4.2 Is the institution involved in recovery activities? Describe any such recovery measures.
- 4.3 What are the planning constraints?
- 4.4 Were some of the activities supported by external organizations? Describe the constraints and positive aspects of these experiences.
- 4.5 What could be done differently? If the interventions were identified at grassroots level, how can this be considered to have a long-term benefit?

In5. What can be done to improve the functioning of these institutions in terms of post-emergency recovery?

#### Interviews with institutions and communities

5.1 What areas need improvement in institutions that work in post-emergency recovery (ask an open-ended question - but make sure the following issues have been addressed)

- Politics
- Information (statistical database before and during the emergency)
- Resources (financial/material)
- Capacity (training, quality of personnel)

L1. What role have livelihood strategies played in the recovery process?

Analyze the types of strategies used in the short or long term, and their impact. Analyze the resources of the affected populations and how they were used. What lessons did populations learn from previous disasters?

#### For institutions:

- L1.1. Describe the post-emergency interventions that were carried out (see In 1-6).
- L1.2 What was the aim of these interventions?
- L1.3 Did the institutions know about the populations' livelihood strategies before the emergency (i.e. how the communities lived)?
- L1.4 To what extent was this information used in designing the intervention strategy?
- L2. Did livelihood strategies differ between men and women, or between socio-economic, age or ethnic groups? Are there differences between mutual-support-group strategies and individual strategies? Why?
- L3. Did the external support take livelihood strategies into account; did the intervention support the populations' strategies? If yes, how? If no, why? Are there any examples of good practices?

#### Institutions

#### Categories

- Financial: Income
- Physical: shelter, infrastructures, land
- Human:
- Social capital
- Natural
- L4. What are the main problems faced by the different groups? Which problems can be resolved by the people themselves, and which need external support?
- L5. How can preparedness and recovery activities be carried out while taking livelihood strategies into account and supporting them? How can communities and institutions be strengthened to face disasters?

#### Institutions

(Ask the above questions)

- L6. To what degree have the affected populations participated in the recovery initiatives? Who participated and why? Identify one or more examples of livelihood strategies to illustrate this point.
- G2. Did the recovery (rehabilitation) interventions promote greater gender equality? For example, do women have greater control over decision-making areas, use and control of resources, changes in the domestic sphere?
- G3. Are there significant differences in terms of recovery between women from different groups (for example ethnic or generational groups)?
- G3.1 Describe how the interventions were chosen, and how the target (beneficiary) group was selected.
- T.1. What happened to the affected population during the recovery period? Did some people improve their living conditions? Did others see their conditions worsen? If yes, what happened? Were there changes in power relations? If yes, why?

Use the list of interventions in the recovery period, in questioning institutions and beneficiaries. (See Livelihood card -  $\ln$  + L)

# List of interventions in the recovery period

- Infrastructures: roads, irrigation
- Social infrastructures: water, schools, health centers, etc.
- Housing
- Income-generating activities
- Re-stocking of animals
- Introduction of new crops (sweet potato for example)
- others .....

Ask (T2-T5). Hold interviews with institutions.

- T.2. Who benefited, or could still benefit from external support, and why?
- T.3. Were the resources made available in a timely manner? Questions can be asked about the intervention phases: when each intervention began and ended (during this 18-month period).
- T.4. Was there a balanced relationship between population needs and supplies (material-financial)? Were the interventions appropriate?
- T.5. Are the benefits of these recovery interventions sustainable in the medium-term (3-5 years)? What impact have the recovery interventions had on the local environment?

#### **EXERCISE 1**

L1. What role did livelihood strategies play in the recovery process? Analyze the types of strategies used in the short or long term, and their impact. Analyze the resources of the affected populations and how they were used. What lessons did the populations learn from previous disasters?

#### For the communities

- (i) Make a resource map before and after the floods; use this map to ask about the different types of family and how they lived before and after the floods.
- (ii) Identify different sources of income from the resource map (among the different types of families).

#### Complete the exercises, using the information with the following questions:

- L1.5 Describe life before the emergency. In terms of natural resources, physical resources (roads, markets, housing, etc); human resources (education levels, distribution in age-sex groups, etc.); social resources (social cohesion); financial resources (employment, income, saving, etc).
- L1.6 Describe life since the emergency (up to the present day) in terms of recovery of resources and livelihood changes in the various families in the zone.
- L2. Did livelihood strategies differ between men and women, or between socio-economic, age or ethnic groups? Are there differences between mutual-support-group strategies and individual strategies? Why? (Use the maps made for question L1 to answer the questions above.)
- L2.1. Have family characteristics been changed as a result of the emergency? Describe any such changes.

Be careful to ask about post-flood interventions. If people refer to interventions c arried out during the current year, they can be recorded but make a note that they relate more to the drought.

Identify interventions that have supported and strengthened population livelihood strategies (use the maps made in L1)

L4. What are the main problems faced by the different groups? Which problems can be resolved by the people themselves, and which need external support?

#### Priority problems faced by the communities

- L5. How can preparedness and recovery activities be carried out, while taking livelihood strategies into account and supporting them? How can communities and institutions be strengthened to cope with disasters?
- L6. To what extent did the affected populations participate in the recovery activities? Who participated and why?

#### Identify one or more examples of livelihood strategies to illustrate this point.

Discuss the key strategies with the communities (irrigation, agricultural crops, income generation, etc.). Describe these strategies. Find out whether all families of different levels participate in these strategies. Find out whether men and women are involved in these strategies.

# Interviews with the community group

Ask about their activities and the extent of popular participation in deciding on the interventions.

- How were the interventions chosen? Who was involved in decision-making?
- Were the interventions effective?
- How sustainable are the interventions?
- Did these priorities change? Explain (take drought problems into account )

Who did they work with in the post-emergency situation? For example:

#### Institutions

- District administration
- District directorates: health, education, social action
- INGC District delegation
- NGOs working in the district
- CBOs in the district (OMM, OJM etc.)
- Churches
- Informal institutions of any type savings and loan, labor unions, etc.
- Private sector

Name of Institution/Description	Activities in recovery period	Comments

In 2. Did the institutions function well during the recovery period, in terms of addressing the needs of the affected populations? Are there differences between institutions? If so, describe them? What are the reasons for such differences?

- 2.8 Is the institution still present in the district?
- 2.9 Did programs or interventions change during the post-emergency period?
- 2.10 What caused such changes?
- 2.11 Describe current programs.
- 2.12 What are the population's needs at the present time?
- 2.13 Is someone addressing these needs?
- 2.14 Are there links between the institutions in the zone? How do they collaborate?

Note that this section highlights the issue of "gender" as such, and not women specifically.

In4. Have the external interventions created local preparedness, response and recovery capacity?

In5. What can be done to improve the functioning of institutions that work in post-emergency recovery?

#### Interviews with the communities

Identify **areas for improvement** in institutions that work in post-emergency recovery (ask an open-ended question - but make sure that the following issues are addressed).

- Politics
- Information (statistical database before and during the emergency)
- Resources (financial/material)
- Capacity (training, quality of personnel)

#### Exercise 2

G1. Did gender relations change after the disaster? If so, how?

#### With the communities

- Mapping of men's activities: (machamba, income from social and domestic activities). Identify the resources that are controlled and/or used by men (distinguish between use and control).
- Mapping of women's activities (machamba, income from social and domestic activities, farm, income generation; social and domestic). Identify the resources that are controlled and/or used by women (distinguish between use and control).

Make a map for before the floods and another one for after (or else note on the first map the changes that have taken place since the disaster).

#### On the map:

- Identify changes in activities: positive and negative
- Discuss the reasons for the changes
- Identify changes in the use and control of resources
- Discuss the reasons for changes in the use and control of resources
- Identify changes in social behavior
- Discuss the reasons for such changes

Carry out this exercise in groups of women and men

Try to identify changes that happened as a result of external intervention (government and donor NGOs, etc.) and changes arising from the effects of the floods.

G2. Have the recovery (rehabilitation) interventions promoted greater gender equality? For example, do women have greater control over decision-making areas, use and control of resources; changes in the domestic sphere?

Using the maps, ask the following questions:

- Indicate who makes decisions in each area identified in the map. Ask if this has changed as a result of the post-emergency interventions.
- Questions relating to control of resources:
  - Land

- Housing
- o Income
- o Food
- Questions on areas of social control:
  - Health
  - Education
  - o Domestic issues/marriage/childcare

# In families of different socio-economic levels

T.1. What happened to the affected population during the recovery period? Did some people improve their living conditions? Did other people see their conditions worsen? If so, what happened? Were there changes in power relations? If so, why?

Ask the interviewee about their post-flood experience

- Type of interventions
- Levels of participation
- Opinion of the interventions
- Opinion of the institutions involved
- Opinion as to who benefited/and who was made worse off in the process
- Ask about preparedness/mitigation for future disasters.
- Ask about changes in socio-economic relations.
- Ask about changes in gender relations.
- T.2. Who benefited, or could still benefit from external support, and why?
- T.3. Were the resources made available in a timely manner? Questions can be asked about the intervention phases when each intervention began and ended (during this 18 month period).
- T.4. Was there a balanced relationship between population needs and supplies (material-financial)? Were the interventions appropriate?
- T.5. Are the benefits of these recovery interventions sustainable in the medium-term (3-5 years)? What has been the impact of the interventions?

#### SUMMARY - QUESTIONS THAT MUST BE ANSWERED:

(Aide memoire to be used in fieldwork - verify that the topics were discussed).

- L1. What role did livelihood strategies play in the recovery process? Analyze the types of strategies used in the short or long term, and their impact. Analyze the resources of the affected populations and how they were used. What lessons did populations learn from previous disasters?
- L2. Did livelihood strategies differ between men and women, or between socio-economic, age or ethnic groups? Are there differences between mutual-support-group strategies and individual strategies? Why?
- L4. What are the main problems faced by the different groups? Which problems can be resolved by the people themselves, and which need external support?

- L5. How can preparedness and recovery activities be carried out while taking livelihood strategies into account and supporting them? How can communities and institutions be strengthened to cope with disasters?
- L6. To what extent did the affected populations participate in the recovery activities? Who participated and why?
- In 2. Did the institutions function well during the recovery period in terms of addressing the needs of the affected populations? Are there differences between the institutions? If so, describe them? What are the reasons for such differences?
- In4. Have the external interventions created local preparedness, response and recovery capacity?
- In5. What can be done to improve the functioning of institutions working in post-emergency recovery?
- G1. Did gender relations change following the disaster? If so, how?
- G2. Have the recovery (rehabilitation) interventions promoted greater gender equality? For example, do women have a greater control over decision-making areas, use and control of resources, changes in the domestic sphere?
- T.1. What happened to the affected population during the recovery period? Did some people see their living conditions improve? Did other people see their conditions worsen? If so, what happened? Were there changes in power relations? If so, why?
- T.2. Who benefited, or could still benefit from external support ,and why?
- T.3. Were the resources made available in a timely manner? Questions can be asked about the intervention phases when each intervention began and ended (during this 18 month period).
- T.4. Was there a balanced relationship between population needs and supplies (material-financial)? Were the interventions appropriate?
- T.5. Are the benefits of these recovery interventions sustainable in the medium-term (3-5 years)? What has been the impact of the interventions?

#### **EXERCISE 1**

#### Communities

- (i) Make a resource map for before and after the floods; use this to ask about the different types of families and how they lived before and after the floods.
- (ii) Use the resource map to find out about different income sources (among different types of families).

During the exercise ask the following questions:

- L1.5. Describe life before the emergency. In terms of natural resources; physical resources (roads, markets, housing, etc); human resources (education levels, distribution in age-sex groups etc.); social resources (social cohesion); financial resources (employment, income, saving, etc.).
- L1.6. Describe life after the emergency (up to the present day) in terms of the recovery of resources and livelihood changes among the different families in the zone.
- L2.1. Have family characteristics changed as a result of the emergency? Describe any such changes.

Be careful to ask about post-flood interventions. If people refer to interventions carried out during the current year, they can be recorded, but make a note that they relate more to the drought. Identify interventions that supported and strengthened population livelihood strategies (use the maps made in L1).

### Identify the priority problems faced by the communities

Identify one or more examples of livelihood strategies to illustrate this point. Discuss key strategies with the communities (irrigation, agricultural crops, income generation, etc.). Describe these strategies. Find out whether all families of different levels participate in the strategies. Find out whether men and women are involved.

#### Interviews with the community group

Ask about their activities and **levels of participation by the people** in deciding on the interventions.

- How were the interventions chosen? Who was involved in decision-making?
- Were the interventions effective?
- How sustainable are the interventions?
- Did these priorities change? Explain (take the problems of drought into account)

Who did they work with in the post-emergency situation?

#### For example:

- District administration
- District directorates: health, education, social action.
- INGC District delegation
- NGOs working in the district
- CBOs in the district (OMM, OJM etc.)
- Churches
- Informal institutions of any type savings and loan, labor unions, etc...
- Private sector

Name of Institution/Description	Activities in recovery period	Comments

- 2.15 Is the institution still present in the district?
- 2.16 Did the programs or interventions change during the post-emergency period?
- 2.17 What caused such changes?
- 2.18 Describe current programs.
- 2.19 What are the population's needs at the present time?
- 2.20 Is someone addressing these needs?
- 2.21 Are there links between the institutions in the zone? How do they collaborate?

Identify **areas for improvement** in institutions that work in post-emergency recovery (ask an open-ended question - but make sure that the following issues are addressed).

- Politics
- Information (statistical database before and during the emergency)
- Resources (financial/material)
- Capacity (training, quality of personnel)

#### Exercise 2

With the communities

Mapping of men's activities: (machamba, income from social and domestic activities). Identify the resources that are controlled and/or used by men (distinguish between use and control).

Mapping of women's activities (machamba, income from social and domestic activities, farm; income generation; social and domestic) identify the resources that are controlled and/or used by women (distinguish between use and control).

Prepare a map for before the floods and another one for after (or else note on the first map changes that have taken place since the disaster).

#### On the map:

- Identify changes in activities: positive and negative
- Discuss the reasons for any changes
- Identify changes in the use and control of resources
- Discuss the reasons for changes in the use and control of resources
- Identify changes in social behavior

• Discuss the reasons for such changes

Carry out this exercise in groups of women and men. Try to identify changes that happened as a result of external intervention (government, donor NGOs, etc.) and changes arising from the effects of the floods.

Using the maps, ask the following:

- Indicate who makes decisions in each area identified in the map. Ask whether this has changed as a result of post-emergency interventions.
- Questions relating to control of resources:
  - Land
  - Housing
  - Income
  - Food
- Questions on areas of social control:
  - Health
  - Education
  - Domestic issues/marriage/childcare

#### Exercise 3

#### In families of different socio-economic levels

Ask the interviewee about his/her post-flood experience

- Type of interventions
- Levels of participation
- Opinion of the interventions
- Opinion of the institutions involved
- Opinion as to who benefited/and who was made worse off in the process
- Ask about preparedness/mitigation for future disasters
- Ask about changes in socio-economic relations
- Ask about changes in gender relations

# List of People Interviewed for Community Survey (In addition to community focus groups)

Name of Interviewee	Organization/	Function
	Community	
Alberto Malolele	Vucoxa	Director
Anne Merceir	Cuso Suco – Vucoxa	Technical Support
Maria Gina Mauaie	LWF	Project Officer
Peter Ernest	World Relief	Coordinator
Maria Elisa	Hospital – Carmelo	Coordinator
Albino Mabunda	Community Nhate	
Kelda Lhongoane	Community Nhate	
Rita Dzovela	Community Nhate	
Fabião Chauque	Community Nhate	
Delfina Macheque	Community Lionde	
Jose Mucavele	Community Lionde	
Dinis Macamo	Caritas	Coordinator
Amelia Cossa	Red Cross/Chokwe	Delegate
Sr. Mucavele	District Government	Administrator
Bernardo Manejo	Nova Mambone	
Rabeca Jaime	Malovane	
Sr Sulemane	Municipal Concil /Vilanculos	Mayor
Lucia Fabiao	Nova Mambone	
Sr. Sitoe	Nova Mambone	
Bendito Banze.	Forum de Natureza em Perigo	Officer
Father Tiago Prado	Jesus alive Ministry	
Euvarista Frange	Health Centre	Director
Ma. Sendela Vilanculos.	Red Cross Vilanculos	Head of Delegation
Bro. Xavier Ramirez.	CARITAS: Vilanculos	
Sr. David	Ass. of fishermen/Govuro	Member
Dietier Kreps	AAA/Vilanculos	
Sra Ivone Pascoal	Action Aid	
Dinis Zacarias	Primary/Vilanculos	Director
Sister Madelena	Mumeme/Marracuene	Fransicano Project
Celina Marcia Fernando	Mumeme	
Claudia Furteknecht	CARE/Vilanculos	Coordinator
Alexandre	Melhalhe/Maimelane/Inhassoro	Secretary
Nhaumenchiula		
Sr. Timtoeo	Vilanculos	Subs. Administrator
Antonio Cumbe	Red Cross	Delegate
Luis Balate	Kulima	Delegate
Angelina Malavele	Mumene /Marracuene	
Lisboa Martins	29 Setembro /Marracuene	
Mafalda Tovela	Mumene/Marracuene	

# References

Abt Associates Inc. with Afrisurvey and Caresoft Lda. 2002. *Mozambique 1999-2000 Floods. Impact Evaluation: Resettlement Grant Activity.* USAID Contract No. PCE-I-00-99-00033-00 Task Order No. 803. USAID. July 2002.

ACT. 2002. ACT Appeal Mozambique: Disaster Preparedness – AFMZ 21. Geneva. January 30, 2002.

ActionAid Mozambique. 2000. *Cyclone and Flood Response Programme. Phase Final Report.* December 2000.

ADB (African Development Bank). 2002. *Mozambique Water and Sanitation Sector Review Volume 1*. May 2002.

AWEPA. 2002. Debt Relief and the HIPC Initiative in African Countries: Case Study of Five African Countries. Occasional Paper Series # 10.

BoM (Bank of Mozambique). 1999. Annual Report 1999. December 1999.

BoM.2000. Annual Report2000. December 2000.

BoM 2001. Annual Report 2001. December 2001.

Batley R. 2002. *Mozambique. A Country Case Study prepared for the OECD DAC Task Force on Donor Practices.* September 2002.

Berg T., Dava F., Muchanga J. 2001. *Post-disaster rehabilitation and seed restoration in flood-affected areas of Xai-Xai District, Mozambique.* FAO. March 2001.

Billetoft J. 1998. *Coping with uncertainty - Petty producers in postwar Mozambique*. Centre for Development Research. Working Paper 98. Copenhagen. April 4, 1998.

Boudreau T. 2001. Food Economy Baseline Profile of the Limpopo River Basin Complex: Gaza Province Mozambique. FEWS NET/Food Economy Group. January 2001.

Brown A. n.d. *Current Issues in Sector-wide Approaches for Health Development – Mozambique Case Study.* Overseas Development Institute, World Health Organization.

CARE International. 2002. Long Range Strategic Plan 2002 – 2006.

CCM (Christian Council of Mozambique). 2002. *Emergency Management and Preparedness Programme EM036*. June 10 2002.

Christie F., Hanlon J. 2001. *Mozambique and the Great Flood of 2000.* International African Institute in association with James Currey and Indiana University Press. 2001.

Coelho Dr J-P B., Littlejohn G M. 2000. El Nino 1997 – 1998: Mozambique Case Study. UNU. May 26 2000.

Cosgrave J., et al. 2001. Independent Evaluation of Expenditure of DEC Mozambique Floods Appeal Funds March 2000 – December 2000. (2 volumes). Valid International and ANSA. July 2001.

DFID (Department for International Development). 1998. *Country Strategy Paper*. September 1998.

DFID. 2001. Mozambique Annual Plan And Performance Review. May 2001.

DFID. 2002. Mozambique Country Profile and Background. (DFID website).

DNA. 1995. National Water Policy. August 1995.

DNA. (National Water Directorate). 2000. *Recommendations by Panel of Experts – International Conference for Mozambique Floods*. October 28, 2000.

European Commission. 1998 Evaluation of Rehabilitation Budget Lines.

European Community. 1997. *National Indicative Programme for Cooperation between Mozambique and the European Community. NIP-8<sup>th</sup> EDF.* 

European Community, Government of Mozambique. 2002. *Country Strategy Paper and National Indicative Programme for the period 2001 – 2007.* February 2002.

RESAL (European Food Security Network). 2000. *Monthly Bulletin.* February 2000.

FEWS NET (Food and Early Warning System Net). 2001a. Food Aid Targeting, Preparedness and Response Planning: Implications of food economy baseline findings in the Limpopo River basin complex. January 31, 2001.

FEWS NET. 2001b. Development Planning: Some implications of the food economy baseline findings in the Limpopo River basin complex. January 31, 2001.

FEWS NET. 2001c. Food economy baseline findings in the Limpopo River basin complex: Gaza Province Mozambique. January 2001.

FEWS NET. 2002a. *FEWS NET Performance Monitoring Report for 2001.* Chemonics International Inc. Washington. January 15, 2002.

FEWS NET. 2002b. Household Food Security Effects of the 2002 Drought in the Limpopo Basin: A Briefing Paper. May 7, 2002.

FEWS NET. 2002c. Mozambique – Monthly Food Security Update. October 22 2002.

Falck H., Landfald K. 2001. *The Poverty Reduction Strategy Process in Mozambique*. Chapter 7 of PRSP Institutionalization Study Final Report. Norad / Sida. August 14, 2001.

FAO (Food and Agriculture Organization). 2000. Some \$13 million urgently needed to help Mozambique's farmers rebuild homes and start planting. Press release March 27, 2000.

FAO GIEWS. 2000. FAO/WFP Crop And Food Supply Assessment Mission To Mozambique. May 31, 2000

FAO. 2002. *Mozambique Artisanal Fisheries Development Mission Formulation Mission 9 – 22 April 2002.* Briefing Note.

Farinha F., Madeira A. 2001. *Christian Aid / Catholic Agency for Overseas Development - Learning Review: "Working Together Learning Together" Final Report.* Maputo. April 20, 2001

Fozzard A. 2002. *How, When and Why does Poverty get Budget Priority. Poverty Reduction Strategy and Public Expenditure in Mozambique.* Case Study 5. Working Paper 167. Overseas Development Institute.

Gastrow P., Mosse M. 2002. *Mozambique: Threats Posed by the Penetration of Criminal Networks*. ISS Regional Seminar. Organized Crime, Corruption and Governance in the SADC Region. Pretoria. 18 - 19 April, 2002.

Gaudrault M. 2000. World Vision Mozambique Emergency Flood Relief: Impact Assessment Machanga District, Sofala Province. October 2000.

GoM (Government of Mozambique). 1999. *National Policy on Disaster Management*. Maputo. October 1999.

GoM. 2000a. Interim Poverty Reduction Strategy Paper. Maputo. February 16, 2000.

Gom. 2000b. Mozambique Floods – International Appeal of the Government of Mozambique for Emergency Relief and Initial Rehabilitation in collaboration with the United Nations (January – August 15, 2000). Maputo. February 24, 2000.

GoM. 2000c. Mozambique Floods – Updated International Appeal of the Government of Mozambique for Emergency Relief and Rehabilitation in collaboration with the United Nations (March to August 2000). Maputo. March 23, 2000.

GoM/ UNDP. 2000a. Mozambique: Post-Emergency Reconstruction Programme. May 2000.

GoM / UNDP. 2000b. *Floods in Mozambique- Final Report.* International Reconstruction Conference. Rome. May 3-4, 2000. CD-ROM.

GoM. 2000c. Report by the Government six months after the International Conference in Rome, 3 – 4 May for the Post-Floods Reconstruction Programme. Maputo. November 2000.

GoM. 2001a. Emergency 2001 International Appeal by the Government of Mozambique in collaboration with the United Nations. Maputo. February 21, 2001.

GoM. 2001b. Capacity Building on Disaster Management. (Project with UNDP). March 2001.

GoM. 2001c. *Action Plan for the Reduction of Absolute Poverty (2001 – 2005)(PARPA).* (Final version approved by the Council of Ministers). April 2001.

GoM. 2001d. Post-Flood Reconstruction Programme for the Central Region of Mozambique. Maputo. July 2001.

GoM. 2001e. *Mineral Resources and Energy Sector Post-emergency Reconstruction Programme*. Maputo. July 12-13 2001.

GoM. Direccao Nacional de Aguas. 2001e. *Sector de Aguas – Reconstrucao Pos-Cheias 2000, Balanco Sumario*. July 2001.

GoM. Ministry of Public Works and Housing. 2001f. *Mozambique Flood Damage Report 2000-01*. National Roads Administration. July 2001.

GoM. Ministry of Public Works and Housing. 2001g. 2000 After Flooding Reconstruction Programme Review. 2001 After Flooding Reconstruction Programme. July 2001.

Republica de Mozambique. 2001h. *Plano de Contingencia – Epoca Chuvosa e de Ciclones 2001/2002.* Maputo December 26 2001. (and English summary)

Hanlon, J. 2002. *Are donors to Mozambique promoting corruption?* Paper submitted to the conference towards New Political Economy of Development. Sheffield. July 3-4, 2002

IFRC. 2002. World Disasters Report 2002. Chapter 3 - Preparedness pays off in Mozambique.

ISDR (International Strategy for Disaster Reduction). 2002. *Living with Risk – a global review of disaster reduction initiatives*. UN/ISDR. Geneva. 2002.

Landau L. 1998. *Rebuilding the Mozambique Economy – Assessment of a Development Partnership.* Country Assistance Review. World Bank. 1998

LWF (Lutheran World Foundation) Mozambique. 2001. 2001 Annual Report.

LWF Mozambique. 2002. 2001 Annual Report.

Maule L. 1999. Assessment of Risks of Natural Disasters in Mozambique: Review of Existing Literature on Frequency and Impact of such Disasters. MSF / AEDES. November 1999.

McGregor J. 1997. *Staking Their Claims: Land Disputes In Southern Mozambique*. LTC Paper 158. Land Tenure Center. University of Wisconsin-Madison. January 1997.

Ministry of Agriculture. 1993. *The Organization, Behavior and Performance of the Informal Food Marketing System in Maputo.* MOA/MSU Working paper No 10. May 28, 1993.

Ministerio de Agricultura e Desenvolvimiento Rural, Comissao de Emergencia da Agricultura. 2000. *Relatorio da Coordenacao da Unidade Operativa da Comissao de Emergencia.* Higino de Marrule, MADR., Guillermo Cuellar, FAO. Maputo. August 23, 2000.

Ministerio de Agricultura e Desenvolvimiento Rural, Comissao de Emergencia da Agricultura. *Programa da Distribuicao de Sementes e Utensilios Agricolas para as Familias Camponesas em Situacao de Emergencia – Campanha Agricola 2000/2001*. Maputo. October 2000.

Ministerio de Agricultura e Desenvolvimento Rural. 2001. *Plano de Accao para Reducao do Impacto da Seca Campanha Agricola 2001/02.* 

MADER (Ministry of Agriculture and Rural Development). 2002. *World Food Summit – Mozambique Progress Report.* National Directorate of Agriculture; National Secretariat of Food Security and Nutrition. 2002.

Ministerio de Agricultura e Desenvolvimento Rural. 2002. *Plano de Accao para Reducao do Impacto da Estagiem 2002.* 

Montes C., et al. 2000. Evaluation of EC Country Strategy Mozambique 1996 – 2000. Investment Development Consultancy France, Development Strategies Italy. December 2000.

Mozambique National Vulnerability Assessment Committee. 2002. *Mozambique Emergency Food Security Assessment Report*. Maputo. September 16, 2002.

Mozambique Red Cross Society. 2000. *Strategic Plan 2001 – 2003*. Mozambique Red Cross Society. 2001a. *Disaster Preparedness and Response Policy*. (Draft). August 7 2001.

Mozambique Red Cross Society. 2001b. *Mozambique Flood Response – Report on Learning Review October 8-10 2001.* 

Mozambique Red Cross Society. 2002a. *Cooperation Agreement Strategy 2002 – 2004.* January 2002.

Mozambique Red Cross Society. 2002b. *Disaster Preparedness and Disaster Response Quarterly Report:* April – June 2002. August 14 2002.

Mozambique Red Cross Society. 2002c. *Community Based Disaster Preparedness Programme Mozambique 2002 – 2005*. Working program document. April 2002.

Mozambique Vulnerability Assessment Committee. 2002d. *Mozambique Emergency Food Security Assessment Report*. September 16, 2002.

National Institute of Statistics. *Censo 97. Il Recenseamento Geral da População e Habitação. Resultados Definitivos.* Maputo, INE. 1999.

Nhate, V. and Simler, K. 2002. *Mapeamento da Pobreza em Moçambique: Desagregação das Estimativas da Pobreza e Desigualdade aos Níveis de Distrito e Posto Administrativo*. Maputo: MPF (Ministry of Planning and Finances, Government of Mozambique) and IFPRI (International Food Policy Research Institute).

OCHA. 2001. Workshop on Lessons Learned from the 2001 Floods in Mozambique. July 27 2001.

OCHA. 2002. Extract from Regional Humanitarian Assistance Strategy in Response to the Crisis in Southern Africa 2002 – 2003.

OECD/African Development Bank. 2002. *African Economic Outlook: Mozambique*.

Save the Children. 2000a. *Mozambique Strategic Plan. Save the Children UK Mozambique Programme* 2000 – 2004.

Save the Children. 2000. Rapid Food Security Assessment Mabote District and Govuro District, Northern Inhambane Province Mozambique. November 14, 2000.

SIDA. 2000a. Semi-Annual Report Mozambique 1 October 1999 – 31 March 2000.

SIDA. 2000b. Semi-Annual Report Mozambique 1 April – 30 September 2000.

SIDA. 2000c. Towards Gender Equality in Mozambique – A Profile on Gender Relations. December 2000.

SIDA. 2001a. Semi-Annual Report Mozambique 1 October 2000 – 31 March 2001.

SIDA. 2001b. Semi-Annual Report Mozambique 1 April 2001 – 31 October 2001.

SIDA. 2002. Semi-Annual Report Mozambigue 1 November 2001 – 30 April 2002.

Simkin P., Gottwals J. 2000. *Final Report – Evaluation of the Lessons Learned from the Mozambique humanitarian flood relief operation.* September 9, 2000.

Strasberg P J., Kloeck-Jenson S. 2002. *Challenging Conventional Wisdom: Smallholder Perception and Experience of Land Access and Tenure Security in the Cotton Belt of Northern Mozambique.* Working Paper no 48. Land Tenure Center University of Wisconsin-Madison. April 2002.

Tanner C. 1996. The land question in Mozambique (Part 1): Elements for discussion. FAO. December 1996.

Tanner, C. 2002. *Law-making in an African context: the 1997 Mozambican Land Law.* FAO Legal Paper Online no. 26. March 2002.

UK Parliament. 2000a. *Government Response to the Committee's Report on Mozambique Memorandum from the Secretary of State for International Development.* Appendix I

UK Parliament. 2000b. *Office for the Co-Ordination of Humanitarian Affairs Response to the Committee's Report on Mozambique*. Response to the Report of the International Development Committee, House Of Commons, on Mozambique. Appendix II. July 12, 2000.

UN. 2000. An Evaluation of the UN System Interventions in Capacity Building and Poverty Eradication in Mozambique 1985 – 1999. Department of Social and Economic Affairs, UN Secretariat.

UNDP. 1991. Revised Procedures and Guidelines for the Round Table Process. March 1991.

UNDP. 1998. *Mozambique – Peace and Economic Growth: Opportunities for Human Development.* National Human Development Report 1998.

UNDP. 1999. *Mozambique - Economic Growth and Human Development: Progress, Obstacles and Challenges.* Summary.

UNDP. 2000. *Mozambique – Education and Human Development: Trajectory, lessons and challenges for the 21st Century.* National Human Development Report 2000.

UNDP. 2001. Project Document – Capacity Building for Disaster Management with INGC. June 2001.

UNDP. 2002. Human Development Report 2002. UNDP 2002.

UNDP. 2002. *Mozambique. Gender, women and human development: An agenda for the future.* National Human Development Report 2001.

UN General Assembly. 2002. Assistance to Mozambique: Report of the Secretary-General (A/57/97-E/2002/76). Economic and Social Council Fifty-seventh session. 25 Jun 2002

UNICEF. 2000a. Lessons Learnt from Mozambique Floods.?

UNICEF. 2000b. *UNICEF Core Corporate Commitments in Emergencies (Martigny)*. Executive Board May May 22-26, 2000.

UNICEF Mozambique. 2000c. *Emergency Preparedness and Response Plan 2000-2001*. December 15, 2000.

UNICEF Mozambique. 2000d. *Implementation Report on Emergency 2000 – Phase 1 and 2.* Maputo December 2000.

UNICEF. 2000e. *Mozambique Flood Relief – Executive Summary.* 

UNICEF Mozambique. 2001. Emergency Preparedness, Response and Rehabilitation: 2001 Consolidated Donor Report.

UNICEF / Government of Mozambique. 2002. *Master Plan of Operations 2002 – 2006. Programme of Cooperation between the Government of the Republic of Mozambique and the United Nations Children's Fund.* 

UNICEF Mozambique. 2002. Emergency Preparedness and Response Plan 2002. February 2002.

UNICEF. 2002. Situation Up-date: Mozambique. May 10, 2002.

UNICEF Mozambique. 2002. *Implementation Report for Emergency Preparedness, Response and Rehabilitation Activities: 1 January – 31 December 2001*. Maputo June 2002.

UNICEF. 2002. Mozambique Drought – fundraising proposal for immediate response and vulnerability reduction 1 July 2002 – 30 June 2003. (undated).

UN Resident Coordinator Mozambique. 2001a. 2000 Annual Report of the United Nations Resident Coordinator Mozambique – Surviving the Floods Together. February 28 2001.

UN Resident Coordinator Mozambique. 2001b. *Mozambique Floods Final Report*. May 31 2001.

UN System Mozambique. 2000a. Mozambique Floods Lessons Learned. Resident Coordinator. July 3 2000.

UN System Mozambique. 2000b. Common Country Assessment. November 2000.

UN System Mozambique. 2000c. *Inter-Agency Emergency Preparedness and Response Plan January – August 2001*. December 2000.

UN System Mozambique. 2001. *Mozambique. United Nations Development Assistance Framework UNDAF 2002 – 2006.* April 27 2001.

UN System Mozambique. 2002. Inter-Agency Emergency Preparedness and Response Plan – Floods, Cyclones, Drought 2002.

USAID (United States Agency for International Development) FEWS NET. 2001. Food Economy Baseline Profile of the Limpopo River Basin Complex: Gaza Province Mozambique. January 31 2001.

USAID FEWS NET. 2002. *FEWS NET Annual Performance and Monitoring Report for 2000.* Chemonic s International Inc. Washington. December 18 2000.

Wils, A. (ed). 2002. *Population-Development-Environment in Mozambique. Background Readings.* Interim Report IR-02-049. IIASA. July 4, 2002.

WFP (World Food Programme). 2001a. Country Strategy Outline – Mozambique. April 2, 2001.

WFP. 2001b. Mid-term Evaluation of Country Programme – Mozambique (1998 – 2001). April 2, 2001.

WFP. 2001c. Evaluation Recommendations and Management Responses – Country Programme Mozambique (1998 – 2001). April 20, 2001.

WFP. 2001d. *Country Programme – Mozambique (2002 – 2006)*. September 12, 2001.

WHO. 2001e. WHO Final Report on Floods in Mozambigue. April 30, 2001.

World Bank. 1995. Operation Policy – Emergency Recovery Assistance. OP 8.50. August 1995.

World Bank. 2000a. The World Bank in Mozambique. (Undated)

World Bank. 2000b. *PID Mozambique – Flood Emergency Recovery Project (FERP)*, Project ID MZPE70432. Report no PID8890. March 27, 2000.

World Bank. 2000c. Republic of Mozambique. A Preliminary Assessment of Damage from the Flood and Cyclone Emergency of February-March 2000. March 27, 2000.

World Bank. 2000d. *Memorandum and Recommendation of the President of the International Development Association to the Executive Directors on a Proposed Credit of SDR 22.4 Million (US\$30 Million equivalent) to the Republic of Mozambique for a Flood Emergency Recovery Project.* Report No T -7370-Moz. April 7, 2000.

World Bank. 2000e. *Technical Annex for a Proposed Credit of SDR 22.4 Million (US\$30 Million equivalent) to the Republic of Mozambique for a Flood Emergency Recovery Project*. Report No T -7370-Moz. April 7, 2000.

World Bank. 2000f. *Mozambique Country Assistance Strategy*, Report no 20521. June 14, 2000.

World Bank. 2001a. *Mozambique: Repairing the Ravages of War – Initiation Societies and Community Schooling.* Indigenous Knowledge Notes. No. 33. June 2001.

World Bank. 2001b. Assessment of the Mozambique PRSP. Report no. 22664 Moz. August 28, 2001.

World Bank. 2001c. World Bank and IMF support US\$600 Million in Additional Debt Service Relief for Mozambique under enhanced HIPC Initiative. Mozambique's total debt stock reduced by nearly three-quarters. Press release. September 25, 2001.

World Bank. 2001d. *Mozambique – Public sector Reform. Civil Service Reform Project ID MZPE72080.* Report No. PID10764. October 12 2001.

World Bank. 2002. Implementation Completion Report (IDA 33360) on a Credit in the Amount of US\$30 Million to the Republic of Mozambique for the Flood Emergency Recovery Project. September 27, 2002.



# THE WORLD BANK

# **Hazard Management Unit**

1818 H Street, N.W. Washington, D.C. 20433 USA

World Wide Web: http://www.worldbank.org/hazards